# SCREENING REPORT FOR AN ENVIRONMENTAL AUTHORIZATION AS REQUIRED BY THE 2014 EIA REGULATIONS – PROPOSED SITE ENVIRONMENTAL SENSITIVITY

#### **EIA Reference number:**

**Project name:** Erf 699 Plettenberg Bay in the Bitou Municipality & Division of Knysna, Western

Cape

Project title: Residential Dwelling

Date screening report generated: 31/07/2023 10:36:38

**Applicant:** Mr Anderson

**Compiler:** Eco Route Environmental Consultancy

**Compiler signature:** 

**Application Category:** Infrastructure | Localised infrastructure | Infrastructure in the Sea\_Estuary\_Littoral Active Zone\_Development Setback\_100M Inland or coastal public property



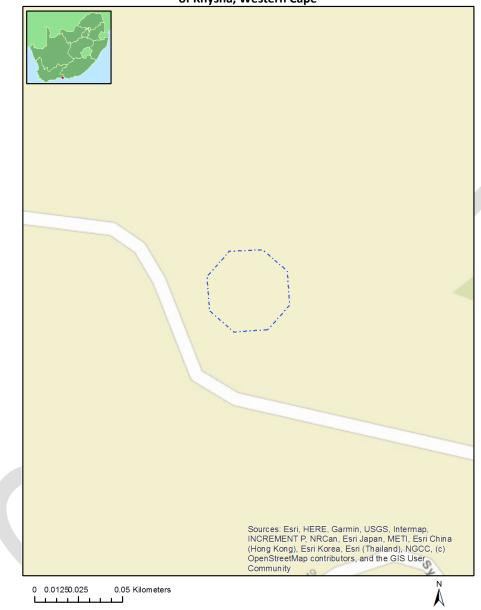
## **Table of Contents**

Proposed Project Location	3
Orientation map 1: General location	3
Map of proposed site and relevant area(s)	4
Cadastral details of the proposed site	4
Wind and Solar developments with an approved Environmental Authorisation or applications under consideration within 30 km of the proposed area	4
Environmental Management Frameworks relevant to the application	4
Environmental screening results and assessment outcomes	5
Relevant development incentives, restrictions, exclusions or prohibitions	5
Proposed Development Area Environmental Sensitivity	5
Specialist assessments identified	5
Results of the environmental sensitivity of the proposed area	7
MAP OF RELATIVE AGRICULTURE THEME SENSITIVITY	7
MAP OF RELATIVE ANIMAL SPECIES THEME SENSITIVITY	3
MAP OF RELATIVE AQUATIC BIODIVERSITY THEME SENSITIVITY	Э
MAP OF RELATIVE ARCHAEOLOGICAL AND CULTURAL HERITAGE THEME SENSITIVITY10	J
MAP OF RELATIVE CIVIL AVIATION THEME SENSITIVITY1	
MAP OF RELATIVE DEFENCE THEME SENSITIVITY	2
MAP OF RELATIVE PALEONTOLOGY THEME SENSITIVITY13	3
MAP OF RELATIVE PLANT SPECIES THEME SENSITIVITY	4
MAP OF RELATIVE TERRESTRIAL BIODIVERSITY THEME SENSITIVITY	5

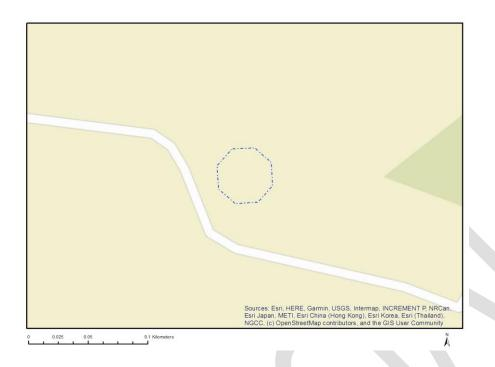
## **Proposed Project Location**

## Orientation map 1: General location

General Orientation: Erf 699 Plettenberg Bay in the Bitou Municipality & Division of Knysna, Western Cape



## Map of proposed site and relevant area(s)



## Cadastral details of the proposed site

#### Property details:

No	Farm Name	Farm/ Erf No	Portion	Latitude	Longitude	Property Type
1	PLETTENBERG BAY	699	0	34°2'59.31S	23°22'27.5E	Erven

Development footprint<sup>1</sup> vertices: No development footprint(s) specified.

Wind and Solar developments with an approved Environmental Authorisation or applications under consideration within 30 km of the proposed area

No nearby wind or solar developments found.

Environmental Management Frameworks relevant to the application

No intersections with EMF areas found.

<sup>&</sup>lt;sup>1</sup> "development footprint", means the area within the site on which the development will take place and incudes all ancillary developments for example roads, power lines, boundary walls, paving etc. which require vegetation clearance or which will be disturbed and for which the application has been submitted.

## Environmental screening results and assessment outcomes

The following sections contain a summary of any development incentives, restrictions, exclusions or prohibitions that apply to the proposed development site as well as the most environmental sensitive features on the site based on the site sensitivity screening results for the application classification that was selected. The application classification selected for this report is: Infrastructure | Localised infrastructure | Infrastructure in the Sea\_Estuary\_Littoral Active Zone\_Development Setback\_100M Inland or coastal public property.

## Relevant development incentives, restrictions, exclusions or prohibitions

The following development incentives, restrictions, exclusions or prohibitions and their implications that apply to this site are indicated below.

Incentive, restriction or prohibition	Implication
South African Conservation Areas	https://screening.environment.gov.za/ScreeningDownloads/DevelopmentZones/SACAD OR 2023 Q1 Metadata.pdf

## Proposed Development Area Environmental Sensitivity

The following summary of the development site environmental sensitivities is identified. Only the highest environmental sensitivity is indicated. The footprint environmental sensitivities for the proposed development footprint as identified, are indicative only and must be verified on site by a suitably qualified person before the specialist assessments identified below can be confirmed.

Theme	Very High	High	Medium	Low
	sensitivity	sensitivity	sensitivity	sensitivity
Agriculture Theme		Х		
Animal Species Theme		Х		
Aquatic Biodiversity Theme	X			
Archaeological and Cultural	X			
Heritage Theme				
Civil Aviation Theme		X		
Defence Theme				Χ
Paleontology Theme	Х			
Plant Species Theme				Х
Terrestrial Biodiversity Theme	Х			

#### Specialist assessments identified

Based on the selected classification, and the known impacts associated with the proposed development, the following list of specialist assessments have been identified for inclusion in the assessment report. It is the responsibility of the EAP to confirm this list and to motivate in the assessment report, the reason for not including any of the identified specialist study including the provision of photographic evidence of the site situation.

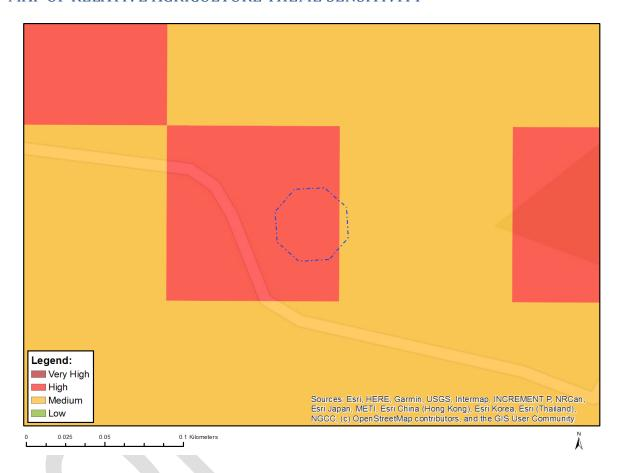
Assessment rotocor	No	Specialist	Assessment Protocol
--------------------	----	------------	---------------------

	assessment	
1	Landscape/Visual Impact	https://screening.environment.gov.za/ScreeningDownloads/Asse
	Assessment	ssmentProtocols/Gazetted General Requirement Assessment P
		<u>rotocols.pdf</u>
2	Archaeological and	https://screening.environment.gov.za/ScreeningDownloads/Asse
	Cultural Heritage Impact	ssmentProtocols/Gazetted General Requirement Assessment P
	Assessment	<u>rotocols.pdf</u>
3	Palaeontology Impact	https://screening.environment.gov.za/ScreeningDownloads/Asse
	Assessment	ssmentProtocols/Gazetted_General_Requirement_Assessment_P
		<u>rotocols.pdf</u>
4	Terrestrial Biodiversity	https://screening.environment.gov.za/ScreeningDownloads/Asse
	Impact Assessment	ssmentProtocols/Gazetted Terrestrial Biodiversity Assessment
		<u>Protocols.pdf</u>
5	Aquatic Biodiversity	https://screening.environment.gov.za/ScreeningDownloads/Asse
	Impact Assessment	ssmentProtocols/Gazetted Aquatic Biodiversity Assessment Pr
		<u>otocols.pdf</u>
6	Marine Impact	https://screening.environment.gov.za/ScreeningDownloads/Asse
	Assessment	ssmentProtocols/Gazetted General Requirement Assessment P
		<u>rotocols.pdf</u>
7	Avian Impact Assessment	https://screening.environment.gov.za/ScreeningDownloads/Asse
		ssmentProtocols/Gazetted Avifauna Assessment Protocols.pdf
8	Geotechnical Assessment	https://screening.environment.gov.za/ScreeningDownloads/Asse
		ssmentProtocols/Gazetted General Requirement Assessment P
		<u>rotocols.pdf</u>
9	Socio-Economic	https://screening.environment.gov.za/ScreeningDownloads/Asse
	Assessment	ssmentProtocols/Gazetted General Requirement Assessment P
		<u>rotocols.pdf</u>
10	Plant Species Assessment	https://screening.environment.gov.za/ScreeningDownloads/Asse
		ssmentProtocols/Gazetted Plant Species Assessment Protocols.
		<u>pdf</u>
11	Animal Species	https://screening.environment.gov.za/ScreeningDownloads/Asse
	Assessment	ssmentProtocols/Gazetted Animal Species Assessment Protoco
		<u>ls.pdf</u>

## Results of the environmental sensitivity of the proposed area.

The following section represents the results of the screening for environmental sensitivity of the proposed site for relevant environmental themes associated with the project classification. It is the duty of the EAP to ensure that the environmental themes provided by the screening tool are comprehensive and complete for the project. Refer to the disclaimer.

#### MAP OF RELATIVE AGRICULTURE THEME SENSITIVITY



Very High sensitivity	High sensitivity	Medium sensitivity	Low sensitivity
	X		

Sensitivity	Feature(s)
High	Land capability;09. Moderate-High/10. Moderate-High
Medium	Land capability;06. Low-Moderate/07. Low-Moderate/08. Moderate

### MAP OF RELATIVE ANIMAL SPECIES THEME SENSITIVITY

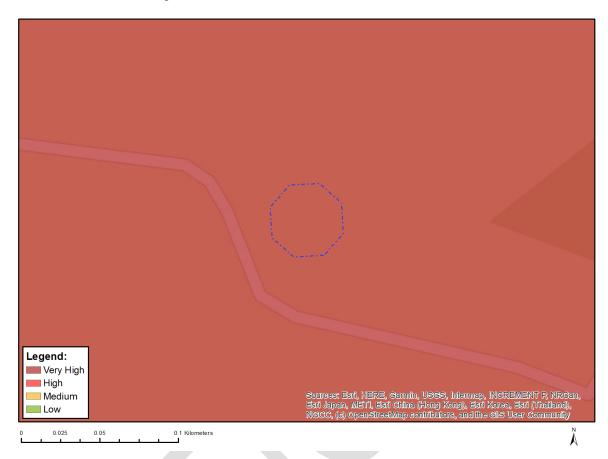


Where only a sensitive plant unique number or sensitive animal unique number is provided in the screening report and an assessment is required, the environmental assessment practitioner (EAP) or specialist is required to email SANBI at <a href="mailto:eiadatarequests@sanbi.org.za">eiadatarequests@sanbi.org.za</a> listing all sensitive species with their unique identifiers for which information is required. The name has been withheld as the species may be prone to illegal harvesting and must be protected. SANBI will release the actual species name after the details of the EAP or specialist have been documented.

Very High sensitivity	High sensitivity	Medium sensitivity	Low sensitivity
	X		

Sensitivity	Feature(s)
High	Aves-Hydroprogne caspia
High	Aves-Bradypterus sylvaticus
Medium	Amphibia-Afrixalus knysnae
Medium	Mammalia-Chlorotalpa duthieae
Medium	Sensitive species 8
Medium	Invertebrate-Sarophorus punctatus
Medium	Invertebrate-Aneuryphymus montanus

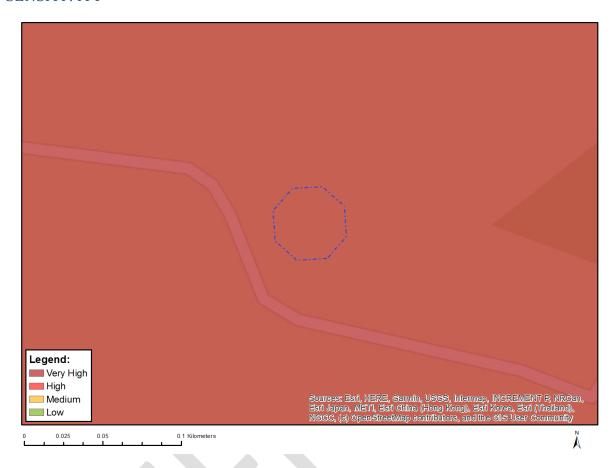
## MAP OF RELATIVE AQUATIC BIODIVERSITY THEME SENSITIVITY



Very High sensitivity	High sensitivity	Medium sensitivity	Low sensitivity
X			

Sensitivity	Feature(s)
Very High	FEPA Subcatchment

## MAP OF RELATIVE ARCHAEOLOGICAL AND CULTURAL HERITAGE THEME SENSITIVITY



Very High sensitivity	High sensitivity	Medium sensitivity	Low sensitivity
X			

Sensitivity	Feature(s)	
Very High	Within 2km of a Grade II Heritage site	

## MAP OF RELATIVE CIVIL AVIATION THEME SENSITIVITY



Very High sensitivity	High sensitivity	Medium sensitivity	Low sensitivity
	X		

Sensitivity Feature(s)	
High	Within 8 km of other civil aviation aerodrome

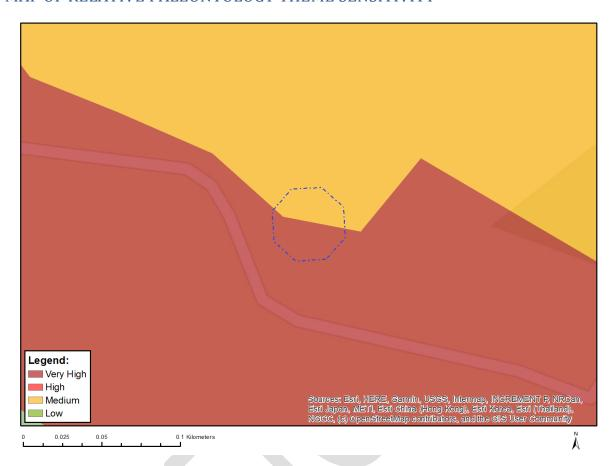
## MAP OF RELATIVE DEFENCE THEME SENSITIVITY



Very High sensitivity	High sensitivity	Medium sensitivity	Low sensitivity
			Χ

Sensitivity	Feature(s)	
Low	Low Sensitivity	

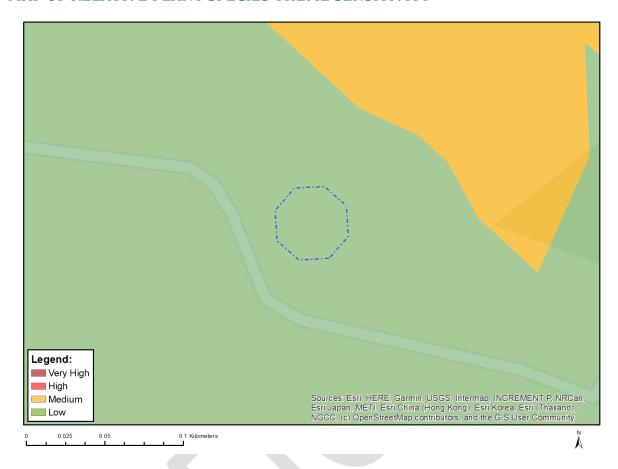
## MAP OF RELATIVE PALEONTOLOGY THEME SENSITIVITY



Very High sensitivity	High sensitivity	Medium sensitivity	Low sensitivity
X			

Sensitivity	Feature(s)
Medium	Features with a Medium paleontological sensitivity
Very High	Features with a Very High paleontological sensitivity

### MAP OF RELATIVE PLANT SPECIES THEME SENSITIVITY



Where only a sensitive plant unique number or sensitive animal unique number is provided in the screening report and an assessment is required, the environmental assessment practitioner (EAP) or specialist is required to email SANBI at <a href="mailto:eiadatarequests@sanbi.org.za">eiadatarequests@sanbi.org.za</a> listing all sensitive species with their unique identifiers for which information is required. The name has been withheld as the species may be prone to illegal harvesting and must be protected. SANBI will release the actual species name after the details of the EAP or specialist have been documented.

Very High sensitivity	High sensitivity	Medium sensitivity	Low sensitivity
			Χ

Sensitivity	Feature(s)
Low	Low Sensitivity

## MAP OF RELATIVE TERRESTRIAL BIODIVERSITY THEME SENSITIVITY



Very High sensitivity	High sensitivity	Medium sensitivity	Low sensitivity
X			

Sensitivity	Feature(s)
Very High	CBA 1: Terrestrial
Very High	FEPA Subcatchment
Very High	National Protected Area Expansion Strategy (NPAES)
Very High	SANParks (Buffer)_Garden Route National Park