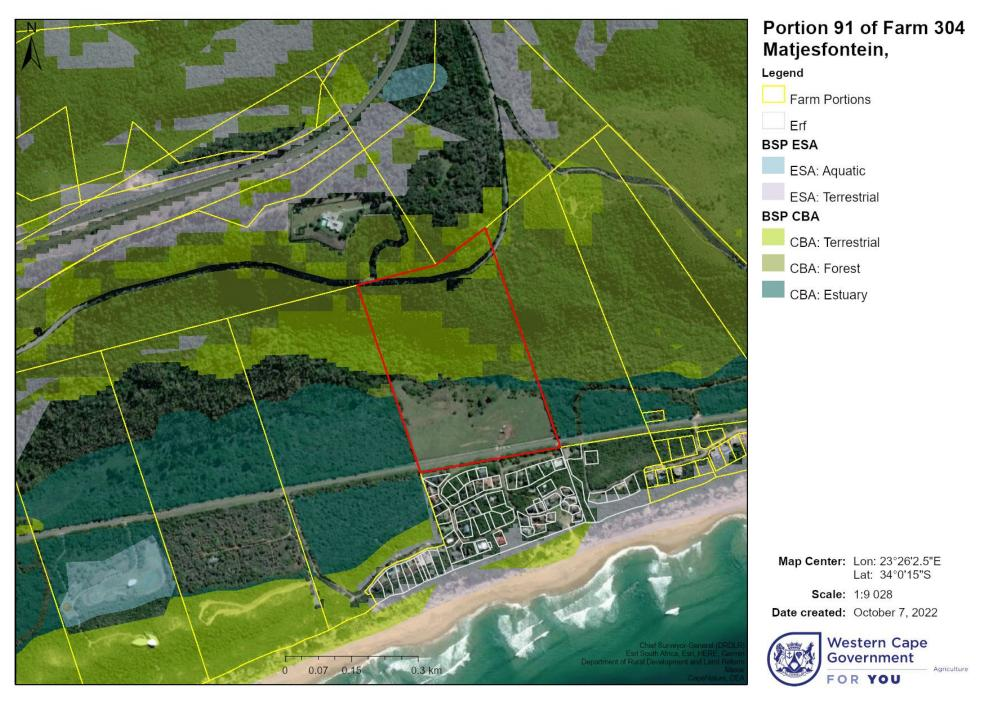
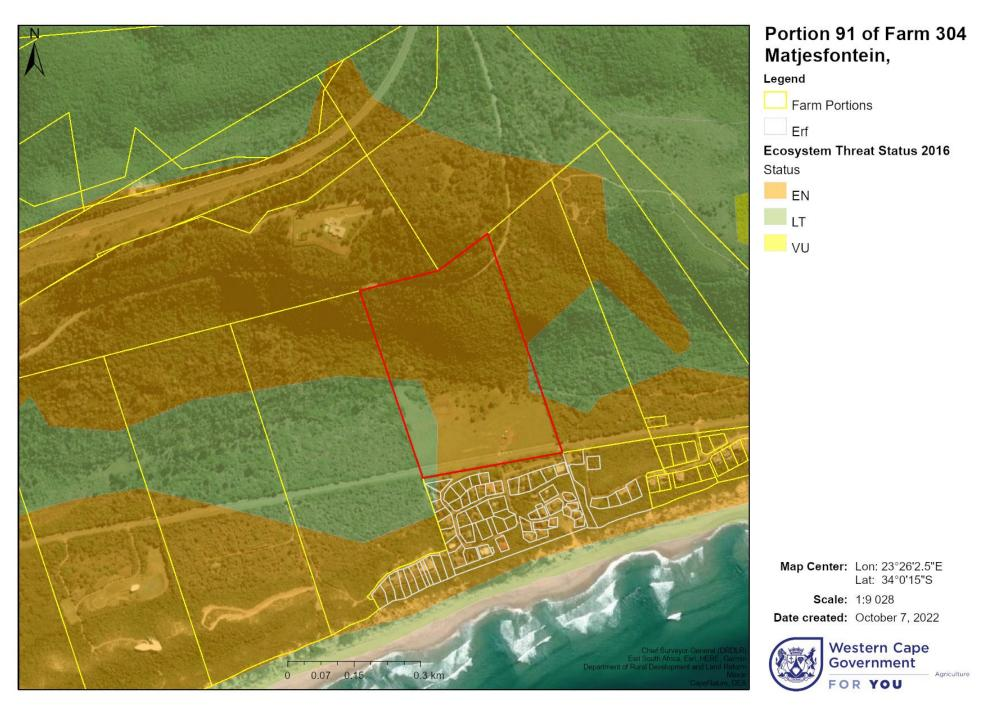


Western Cape Biodiversity Spatial Plan of the site and surrounding areas (Plants, Animals and Terrestrial Biodiversity Report by David Hoare Consulting (Pty)

Ltd, dated 16 March 2023).



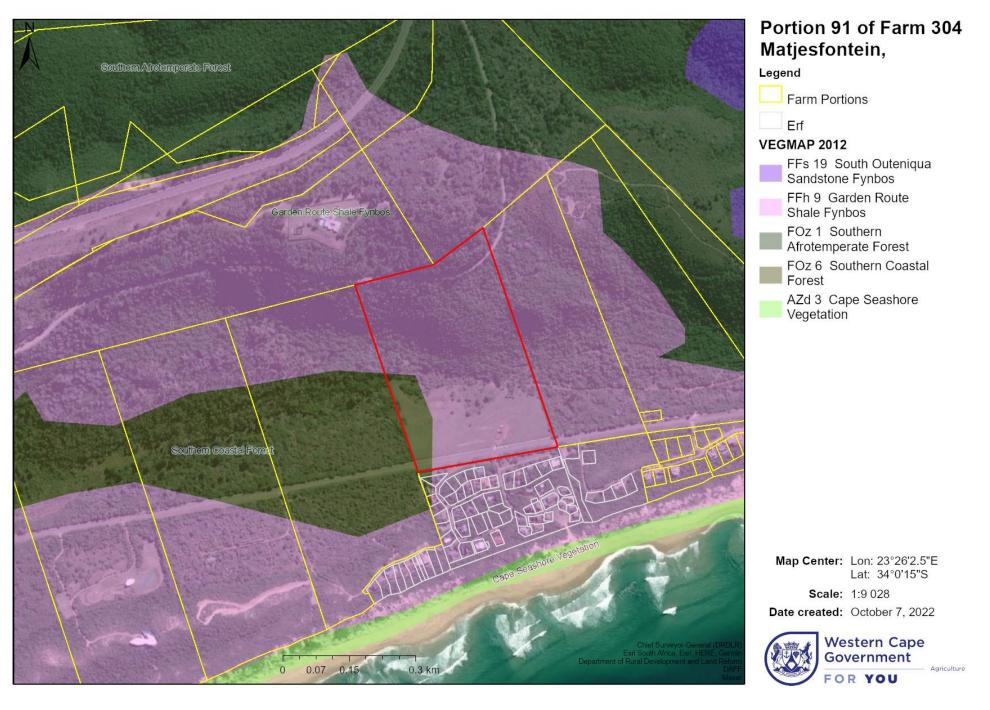
Critical Biodiversity Areas and Ecological Support Areas.

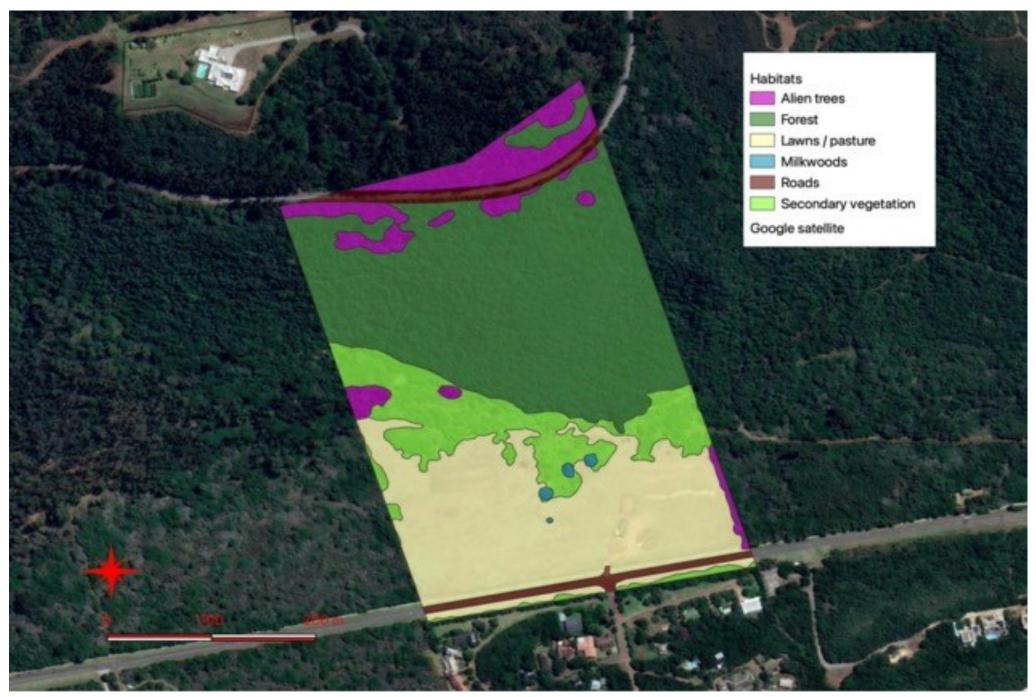


Ecological Threat Status (Endangered and Least Concern).

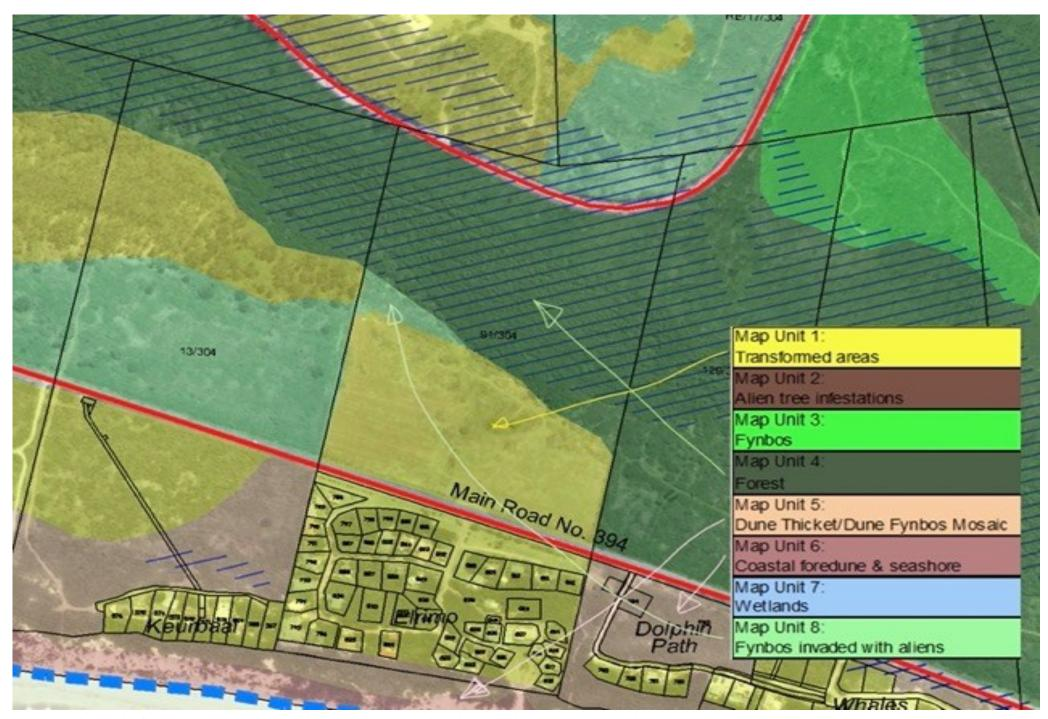


Regional vegetation types of the site and surrounding areas (Plants, Animals and Terrestrial Biodiversity Report by David Hoare Consulting (Pty) Ltd, dated 16 March 2023).





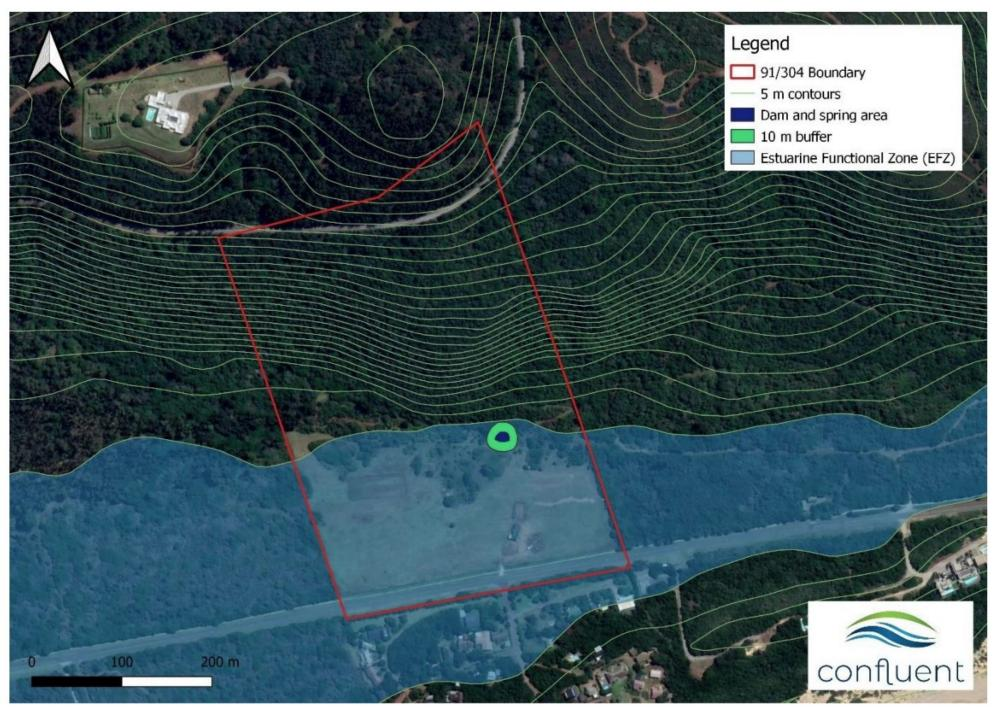
Map of habitats on site (Plants, Animals and Terrestrial Biodiversity Report by David Hoare Consulting (Pty) Ltd, dated 16 March 2023).



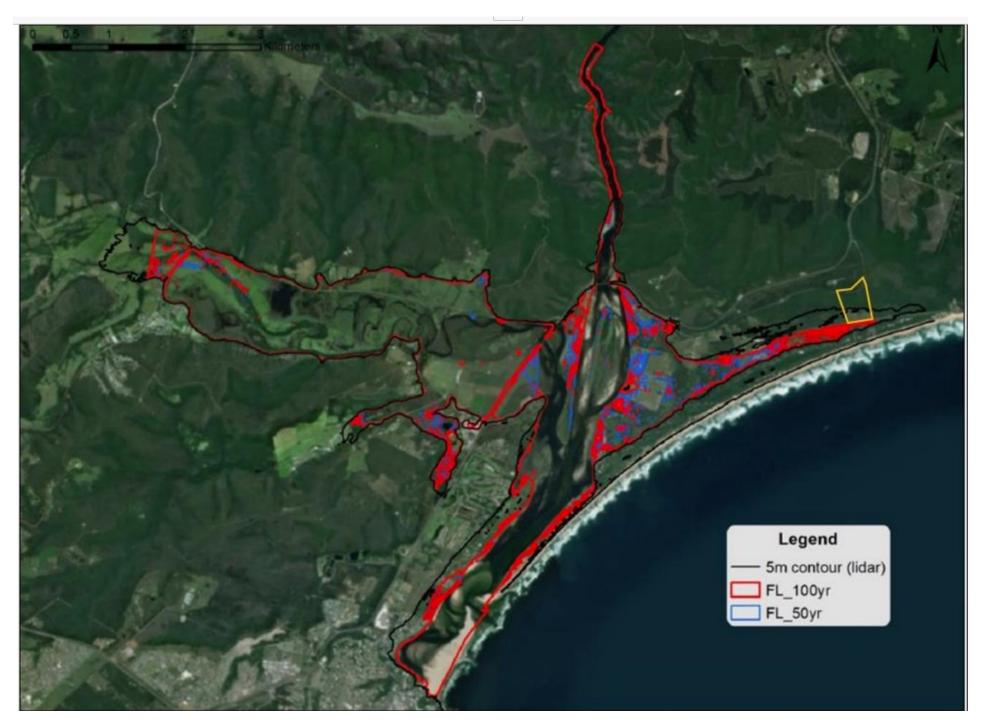
Habitat Units from KELASP (Plants, Animals and Terrestrial Biodiversity Report by David Hoare Consulting (Pty) Ltd, dated 16 March 2023).



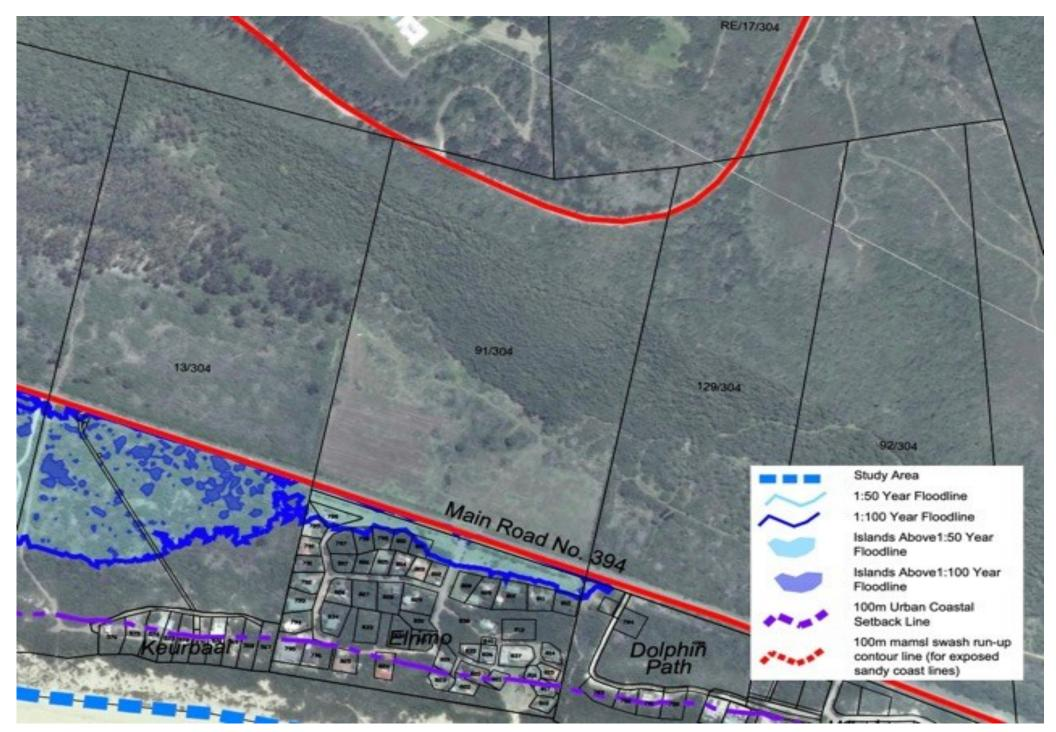
Location of the property in relation to mapped freshwater features.



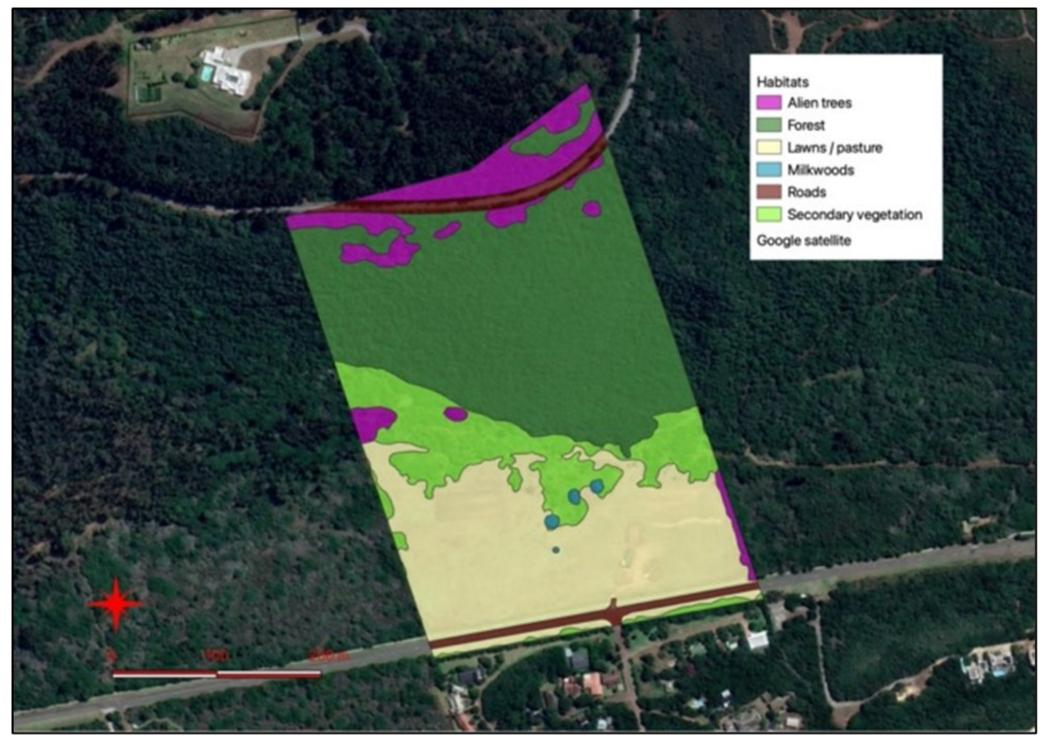
Location of the small, excavated dam and spring along with the mapped 10 m buffer.



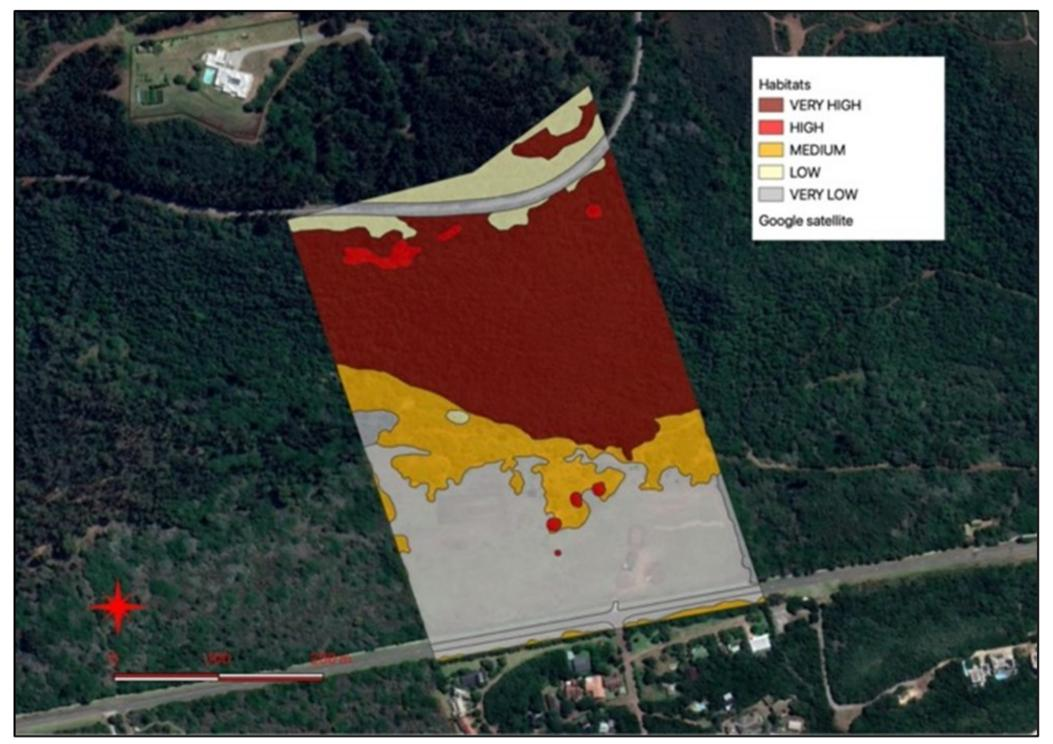
Mapped floodlines according to the Keurbooms-Bitou Estuary Management Plan indicating the proposed development site.



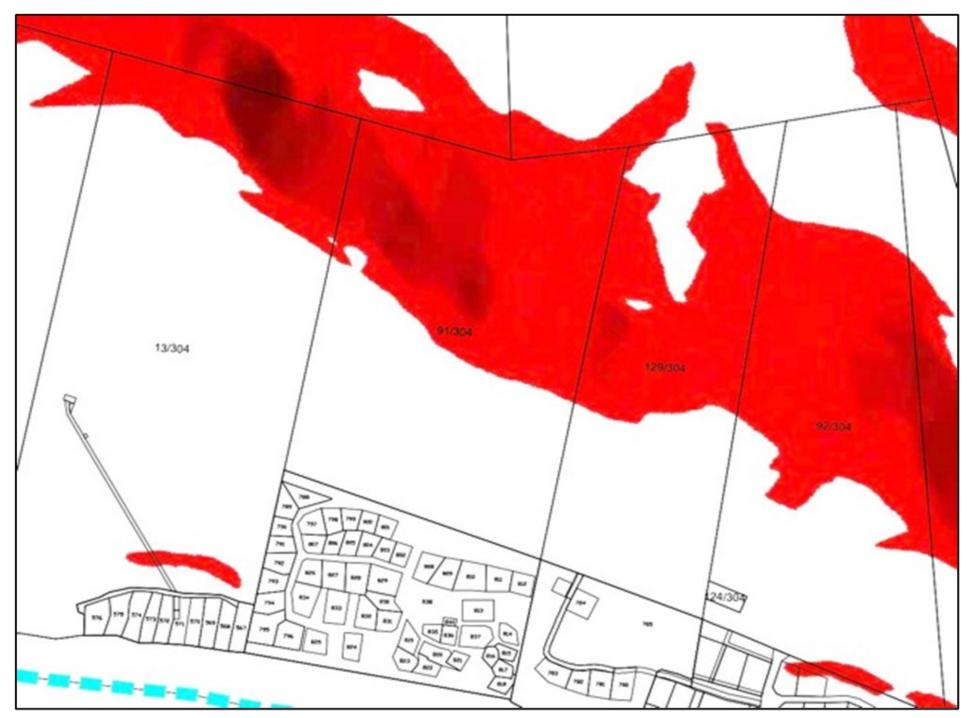
Floodlines and wetlands from KELASP (Plants, Animals and Terrestrial Biodiversity Report by David Hoare Consulting (Pty) Ltd, dated 16 March 2023).



Map of habitats on site



Habitat sensitivity on site



Slope Analysis from KELASP - slopes steeper than 1:4