Aquatic Specialist Assessment for a Section 24G and Water Use License Application at 17 / 232 Redford Farm, Knysna.



Prepared by Dr. Jackie Dabrowski of Confluent Environmental (Pty) Ltd

For

Ecoroute / Ecosense

September 2021

Updated June 2022



Tel: 083 256 3159

Email: jackie@confluent.co.za

DECLARATION OF CONSULTANTS INDEPENDANCE

I consider myself bound to the rules and ethics of the South African Council for Natural Scientific Professions (SACNASP);

• At the time of conducting the study and compiling this report I did not have any interest, hidden or otherwise, in the proposed development that this study has reference to, except for financial compensation for work done in a professional capacity;

• Work performed for this study was done in an objective manner. Even if this study results in views and findings that are not favourable to the client/applicant, I will not be affected in any manner by the outcome of any environmental process of which this report may form a part, other than being members of the general public;

• I declare that there are no circumstances that may compromise my objectivity in performing this specialist investigation. I do not necessarily object to or endorse any proposed developments, but aim to present facts, findings and recommendations based on relevant professional experience and scientific data;

• I do not have any influence over decisions made by the governing authorities;

• I undertake to disclose all material information in my possession that reasonably has or may have the potential of influencing any decision to be taken with respect to the application by a competent authority to such a relevant authority and the applicant;

• I have the necessary qualifications and guidance from professional experts in conducting specialist reports relevant to this application, including knowledge of the relevant Act, regulations and any guidelines that have relevance to the proposed activity;

• This document and all information contained herein is and will remain the intellectual property of Confluent Environmental. This document, in its entirety or any portion thereof, may not be altered in any manner or form, for any purpose without the specific and written consent of the specialist investigators.

• All the particulars furnished by me in this document are true and correct.

boul

Jackie Dabrowski (Ph.D., Pr.Sci.Nat. *Aquatic Science*) SACNASP Registration Number 115166 Co-director: Confluent Environmental (Pty) Ltd

Qualifications: BSc, BSc Honours (Entomology), MSc & PhD (Veterinary Science)

Expertise: > 10 years' experience working on aquatic ecosystems across South Africa, with a focus on the Southern Cape in the last 3 years. Includes research and consulting expertise, having published > 10 water-related research articles and compiled > 80 aquatic specialist reports. Research and consulting have been in a range of sectors including agriculture, urban developments, linear structures, renewable energy, conservation, and mining.



TABLE OF CONTENTS

1.	I	NTRODUCTION	5
	1.1	Proposed Water Use	5
	1.2	Scope of Work	6
	1.3	Description of Unauthorised Activities	6
2.	C	CHARACTERISTICS OF THE SITE	8
	2.1	Vegetation	9
	2.2	Historical Assessment1	1
	2.3	Conservation Status1	2
	2.3.1	Western Cape Biodiversity Spatial Plan1	2
	2.3.2	National Freshwater Ecosystem Priority Atlas1	3
	2.3.3	Resource Quality Objectives (RQOs) 1	3
3.	S	SITE VISIT	4
	3.1	Sedimentation Downstream1	4
	3.2	Watercourse Classification1	5
4.	F	PES & EIS	5
	4.1	Present Ecological State1	5
	4.1.1	PES Methods	5
	4.1.2	PES Results	6
4	4.2	Ecological Importance and Sensitivity1	9
	4.2.1	EIS Methods1	9
	4.2.2	EIS Results2	0
5.	I	MPACT ASSESSMENT	2
:	5.1	Impact of Current Excavation2	2
:	5.2	Impact of Continuing with Dam Construction2	4
	5.2.1	Construction Phase2	4
	5.2.2	Operational Phase2	7
:	5.3	Impact of Decommissioning and Rehabilitating the Dam	1
6.	C	CONCLUSIONS	6
7.	A	APPENDICES	8
	7.1	Proposed dam design (Jan Brink)3	8
•	7.2	Survey of the current dam site3	9
	7.3	Impact assessment methods3	9
•	7.4	Soil saver matting and revegetation4	1
	7.5	Silt fencing4	3



LIST OF FIGURES

Figure 1. Map of the excavated dam area showing the three farm portions owned by the applicant (Google Earth imagery, March 2021).	. 7
Figure 2. Photo taken of the excavated dam basin showing disturbance of topsoil, subsoil and rock, and the removal of vegetation (17 June 2021)	.7
Figure 3. Location of Portion 17/232 in quaternary catchment K60E	8



Figure 4. Mean monthly rainfall for the catchment (from Freshwater Biodiversity Information System)
Figure 5. Dams identified in the Redford district using satellite imagery
Figure 6. Photos of vegetation in the dam area pre- and post-slashing of alien invaded scrub and pre-earthworks supplied by the landowner (D. Bernard, 25/11/2020)
Figure 7. Isolated specimens of <i>Juncus lomatophyllus</i> and <i>Isolepis</i> sp. in the disturbed watercourse bed
Figure 8. Historical photo of the drainage line that was cleared from 1990 showing the approximate farm boundary for 17/232
Figure 9. Historical photo of the drainage line that was cleared from 2004 showing the approximate farm boundary for 17/232
Figure 10. Areas classified in the Western Cape Biodiversity Spatial Plan
Figure 11. Overwhelmed silt curtain at the outflow of the dam excavation
Figure 12. Stream bed in the excavated area, and downstream with / without sedimentation as labelled
Figure 13. Photos of the site indicating a: the extent of earthworks across the valley effectively eliminating the watercourse channel and bed; b: the lower portion of the excavated area showing the natural vegetation beyond; c: the depth of strip excavations in relation to a soil auger (130 cm), and d: a small area of remnant vegetation on topsoil with some dead pine trees interspersed with indigenous trees and grasses
Figure 14. Annotated photo of the impacted area indicating mitigation measures should construction with the dam continue as described in Table 9 and Table 10
Figure 15. Photo showing the area of disturbance (blue line) and the 10 m buffer of indigenous vegetation that must be actively replanted (red dotted line)
Figure 16. Cross section of recommended gabion check dam excavated into the stream bed to control erosion and slow flow (from Ministry of Environment, Water and
Figure 17. Images of installed soil saver matting and silt fences several weeks after installation
Figure 18. Example of methods recommended to install erosion control matting on sloping areas that require revegetation (Source: Department of Environmental Protection, West Virginia)
Figure 19. Installation of the soil erosion control fence. A: Installing the standards and wires and preparing the trench. B: Fitting the geotextile, tying it on with wire. C: Filling in the trench over the geotextile. D: Applying a mulch against the completed fence (Photos courtesy Ken Coetzee)
Figure 20. Example of methods recommended to install silt fencing (Measurements in inches; Source: Department of Environmental Protection, West Virginia)

1. INTRODUCTION

The land-owners of 17/232 Redford Farm commenced with the construction of an instream dam without prior environmental authorisations. As a result, a rectification process has been initiated by the Department of Environmental Affairs & Development Planning (DEA&DP) under Section 24G of the National Environmental Management Act (NEMA; Act No. 107 of 1998). The activities also triggered Sections 21 c) and i) water uses of the National Water Act (NWA; Act No. 36 of 1998). These water uses are defined as follows:

Section 21c): Impeding or diverting the flow of water in a watercourse, and

Section 21 i): Altering the bed, banks course or characteristics of a watercourse

Confluent Environmental (Pty) Ltd. were appointed by the landowner to conduct the Aquatic Specialist Assessment required for the Section 24G and Water Use License Application (WULA) process.

1.1 Proposed Water Use

The landowner would like to irrigate 3 farm portions to be planted with macadamia nuts under drip irrigation. The farm portions are 17, 15 and 12 / 232 and the total area to be irrigated is 28 ha. The maximum irrigation requirement for the macadamia nut orchards is approximately 116 000 m^3 per annum.

Water storage of 70 000 m³ in an instream dam is proposed to provide sufficient water security for the irrigated area (See proposed dam in Appendix 1). This was determined through the hydrology report (Confluent Environmental) and dam engineer report (Jan Brink) that were commissioned for the Water Use License Application. This would constitute a Section 21 b) water use.

Water sources for storage and irrigation are from the 3 furrow allocations (Existing Lawful Use), surface runoff from the proposed dam's catchment, and a borehole. The estimated 3 furrow allocations are estimated to yield between 25 000 m³ and 50 000 m³ per annum and surface runoff from the catchment is 12 200 m³ per annum (Confluent Environmental Hydrology Report). The volume required from the borehole is the maximum sustainable yield of 69 000 m³ per annum (Confluent Environmental Hydrological Assessment & DHS Groundwater report). The Section 21 a) water use would exclude the Existing Lawful Use provided by the 3 furrow allocations, with the difference applied for in the WULA for the surface runoff and borehole volumes.

In addition to the above water uses, a WULA would need to include Section 21 c) and i) water uses given the existing and proposed future clearing of soil and vegetation within the dam basin, as well as construction of the dam wall across the watercourse.

Should the proposed water uses not be approved through a WULA it may be necessary to rehabilitate the entire area of disturbance.

1.2 Scope of Work

The Scope of Work for the aquatic assessment is informed by the pre-compliance notice and requirements for the Section 24G and WULA process. This includes the following key aspects:

- Provide a map delineating the watercourse and area affected by the unlawful activity.
- Determine the Present Ecological State and Ecological Importance and Sensitivity (PESEIS) of the watercourse in its current and historical condition.
- Compile an impact assessment of the current dam excavation area as well as continuing with construction of the dam;
- Consider the impacts associated with decommissioning and rehabilitating the excavated area;
- For each of these scenarios recommend rehabilitation measures where excavations have removed indigenous vegetation and left soil vulnerable to erosion.

1.3 Description of Unauthorised Activities

At the beginning of 2021 the owners of portion 17 / 232 Redford Farm commenced with construction of an instream dam (Figure 1). The dam is located at the upper extent of a nonperennial watercourse. The intended dam capacity *was* 300 000 m³ with a dam wall height of 17 m. This required volume was calculated based on purchasing 5 farm portions and planting them with Macadamia nuts which require drip irrigation. Subsequently, the applicant secured 3 of the 5 properties (Figure 1), with purchase of the remaining 2 properties uncertain. It has since been shown in the engineering report (J. Brink, November 2021) that even if the full extent of the excavated site is utilised, a maximum storage capacity of 73 000 m³ is attainable with a dam wall height of 17 m.

The appointed earthworks contractor commenced with scraping out the basin area which comprised of steep vegetated valley sides and a watercourse at the bottom of the valley. Alien vegetation was present on the slopes as can be seen in photos of the site provided by the landowner (Figure 6). Topsoil, subsoil, and underlying rock in some places was excavated and stockpiled (Figure 2). The total area excavated and disturbed covers approximately 1.2 ha. Construction of the dam was stopped by receipt of the pre-directive from DEA&DP prior to the dam wall being built. Therefore, no water storage is currently taking place. The water source for the dam was intended to include surface water runoff from the catchment, borehole water, and 3 furrow allocations (1 per portion) through the Rondebosch River Water User Association (RRWUA).

The landowner has undertaken extensive clearing of alien vegetation downstream of the excavated area of the dam on their property, where indigenous vegetation is recovering well. The intention is to maintain this area in as natural a state as possible if the dam is approved. This management action meets the landowner's responsibility in terms of the National Environmental Management: Biodiversity Act 2004 (Act No. 10 of 2004) and in the Alien and Invasive Species Regulations of 2014.



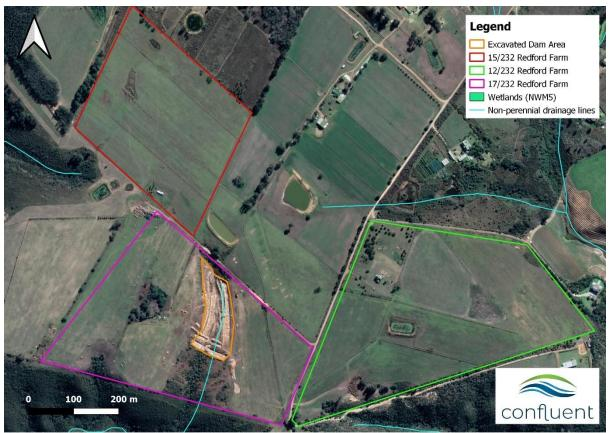


Figure 1. Map of the excavated dam area showing the three farm portions owned by the applicant (Google Earth imagery, March 2021).



Figure 2. Photo taken of the excavated dam basin showing disturbance of topsoil, subsoil and rock, and the removal of vegetation (17 June 2021).



2. CHARACTERISTICS OF THE SITE

Portion 17/232 is in quaternary catchment **K60E** in the Gouritz Water Management Area (Table 1). The dam is excavated into a headwater non-perennial tributary of the Whiskey Creek, which is a tributary of the Keurbooms River. The property is bordered by the Whiskey Creek Nature Reserve to the south, which is an extensive protected area. Historical land use in the catchment was dryland grazing and subsistence crops. Minimal irrigation and storage of water occurred using furrow allocations, of which there are 31 in total on the RRWUA.

Feature	Description	
Water Management Area	Gouritz	
Quaternary catchment	K60E	
Mean Annual Runoff	101 mm	
Mean Annual Precipitation	774 mm	
Ecoregion Level II	20.02, South Eastern Coastal Belt	
Geomorphological Zone	Upper foothills	
NFEPA area	9097, FEPA (Freshwater Ecosystem Priority Area)	
Vegetation Type	Tsitsikamma Sandstone Fynbos (Least Concern)	

Table 1. Summary of relevant catchment features for 17/232, Redford Farm.

The catchment has a relatively high mean annual precipitation (by South African standards) of 774 mm which has distinct bimodal peaks in March (Autumn) and September (Spring; Figure 4).

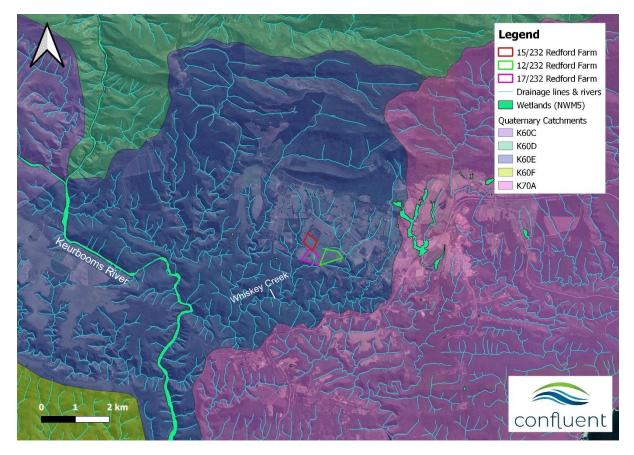


Figure 3. Location of Portion 17/232 in quaternary catchment K60E.

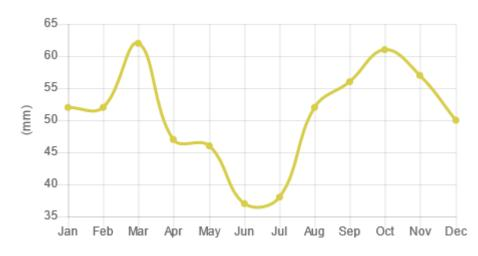


Figure 4. Mean monthly rainfall for the catchment (from Freshwater Biodiversity Information System).

The Redford Farm area in general has small to medium scale agricultural development on mostly lifestyle farms. Most tributaries of the Whiskey Creek have multiple instream farm dams, and approximately 52 were counted in this area (Figure 5). The stream reach upon which the proposed dam is located on Portion 17/232 currently has no other dams.

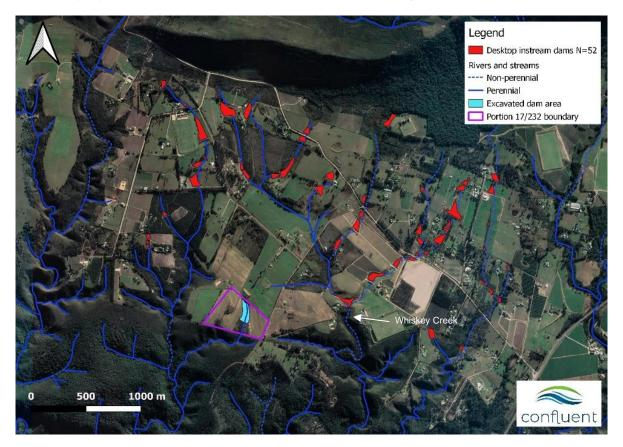


Figure 5. Dams identified in the Redford district using satellite imagery.

2.1 Vegetation

The mapped vegetation type is Tsitsikamma Sandstone Fynbos. The area where vegetation was cleared for excavation of the dam was invaded by alien vegetation including mature black wattle (*Acacia mearnsii*) and *Pinus* sp. trees which are evident in photos of the site prior to



excavation (Figure 6). During the site visit conducted on 17 June 2021, vegetation above and below the excavated area was in relatively good condition consisting largely of indigenous plants typically associated with the area. The state of this vegetation has been assisted by alien clearing conducted by the landowner. It is likely that some indigenous plants typically associated with riparian and possibly wetland areas were in the footprint of the dam and were subsequently cleared during excavation. However, it is not possible to accurately determine the relative proportion of indigenous to alien vegetation.



Figure 6. Photos of vegetation in the dam area pre- and post-slashing of alien invaded scrub and preearthworks supplied by the landowner (D. Bernard, 25/11/2020).

Some isolated specimens of indigenous wetland vegetation were observed to be regenerating in the disturbed channel (Figure 7) indicating that at least remnant indigenous vegetation occurred along the channel.



Figure 7. Isolated specimens of *Juncus lomatophyllus* and *Isolepis* sp. in the disturbed watercourse bed.



2.2 Historical Assessment

Vegetation along the watercourse that was excavated appears to be fairly uniform and similar to that downstream in the Whiskey Creek Nature Reserve according to the historical photo from 1990. This suggests that the watercourse was not heavily invaded by alien vegetation at this time, although it is impossible to be certain of this.



Figure 8. Historical photo of the drainage line that was cleared from 1990 showing the approximate farm boundary for 17/232.

Almost two decades later the extent of vegetation along the drainage line was similar to that in 1990. While the composition of vegetation could not be confirmed, it does appear that more woody, denser vegetation has colonised the drainage line in the 2004 photo. Again, it is not possible to confirm this, and may be due to better resolution in the more recent photo.





Figure 9. Historical photo of the drainage line that was cleared from 2004 showing the approximate farm boundary for 17/232.

2.3 Conservation Status

2.3.1 Western Cape Biodiversity Spatial Plan

The area excavated for the dam was classified in the Western Cape Biodiversity Spatial Plan (WCBSP; 2017) mostly as Ecological Support Area 1 (Aquatic). This is defined as:

"Areas that are not essential for meeting biodiversity targets, but that play an important role in supporting the functioning of Protected Areas or Critical Biodiversity Areas, and are often vital for delivering ecosystem services."

According to the WCBSP the management objective for these areas is:

"Maintain in a functional near-natural state. Some habitat loss is acceptable, provided the underlying biodiversity objectives and ecological functioning are not compromised."

The location of the watercourse immediately upstream of the Whiskey Creek Nature Reserve (the Protected Area) is consistent with the definition. Excavation of the valley for construction of the dam is not consistent with the management objective because entire habitat loss has occurred resulting in complete loss of ecological functioning at this location.

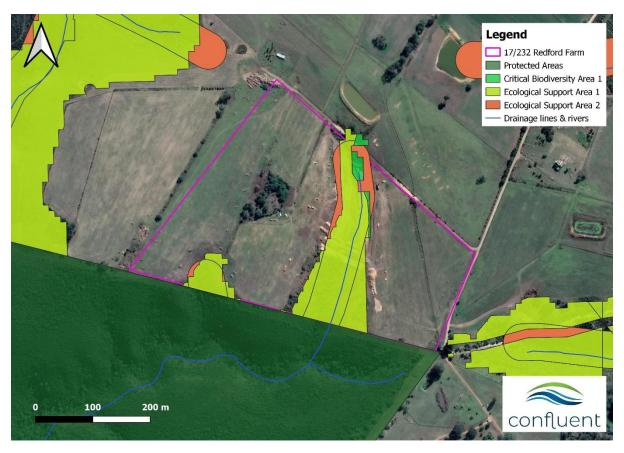


Figure 10. Areas classified in the Western Cape Biodiversity Spatial Plan.

2.3.2 National Freshwater Ecosystem Priority Atlas

The watercourse is within NFEPA area (sub-quaternary reach) 9097, which is categorised as a FEPA (Freshwater Ecosystem Priority Area). A FEPA is an area prioritised for conserving freshwater ecosystems and associated biodiversity. The selection of FEPAs is determined through a process of systematic biodiversity planning using data on freshwater ecosystem types, species and ecological processes. FEPAs should be maintained in a good condition to manage and conserve freshwater ecosystems and to protect water resources for human users. This does not mean that FEPAs should be fenced off from humans, but they should be supported by good planning, decision-making and management. The recommended condition for all river FEPAs is an A or B ecological category (Nel *et al.*, 2011).

2.3.3 Resource Quality Objectives (RQOs)

Resource Quality Objectives (RQOs) are defined as clear goals (numerical or descriptive statements) relating to the quality of a water resource and are set in accordance to the management class for the resource to ensure the water resource is protected. The purpose of RQOs is to set clear objectives for the resource against which water use licenses and the related impacts can be evaluated and managed to achieve a balance between the need to protect and utilise the resource. The Breede-Gouritz Catchment Management Agency (BGCMA) recently concluded an assessment of major rivers in the Water Management Area (DWS, 2018).

The scale of assessment meant that smaller rivers and streams like Whiskey Creek were excluded, and the nearest relevant river system for Redhaus Farm would be Keurbooms River.

The Keurbooms River has 3 endemic fish species, *Pseudobarbus afer*, *Anguilla mossambica*, and *Sandelia capensis*. No exotic fish species have been recorded in the river, and <u>no exotic fish species should be introduced anywhere in the catchment</u>. The largest threats to endemic fish species is predation and habitat modification by exotic fish. High and low flows must be maintained according to levels prescribed in the RQOs. Water quality parameters such as nutrients, salts, and dissolved oxygen must be maintained at present levels (stipulated values in the RQOs). The cumulative impact of a catchment being transformed to more intensive agriculture (ie. Redford Farm area) can result in reduced water quality if the transformation is not well managed both during construction and operational phases.

3. SITE VISIT

The site visit was conducted on 17 June 2021 which is mid-winter. During the site visit it was noted that extensive excavation for the dam had been conducted on steep slopes and valley bottom which included topsoil, subsoil, and underlying rock (Figure 2). The watercourse downstream of the excavation had no flowing water toward the upper extent, very minor flow was present further downstream indicating that it is a gaining stream (gaining water from the ground and slopes through interflow).

3.1 Sedimentation Downstream

A silt fence had been installed at the lower end of the excavated area which was completely filled with silt (Figure 11), and minor sedimentation had already occurred in the stream bed downstream. An Erosion Control Plan (Confluent Environmental) was prepared and submitted to both DEA&DP and the BGCMA for their approval on 26 August 2021. The focus of the plan was the installation of multiple hay bale check dams to reduce eroded soil from reaching downstream. At the time of the first site visit (17 June 2021) the extent of sedimentation was recorded by GPS and had reached 26 m into the watercourse below the excavated area (-33.950721, 23.445723).



Figure 11. Overwhelmed silt curtain at the outflow of the dam excavation.



3.2 Watercourse Classification

The watercourse was classified using methods described by Ollis *et al.* (2016). An entirely accurate classification was constrained by the lack of any vegetation indicators remaining in the valley and the wide-scale disturbance of soil. Therefore, physical and biological indicators in relatively undisturbed habitat upstream and downstream of the excavated area were used for classification. While the upper-most section has a small area of wetland vegetation this is partially due to seepage from a small dam on the adjacent property. Downstream of the excavated area, there is a distinct channel and riparian vegetation with no distinct wetland features.

The watercourse is therefore classified as a non-perennial drainage line.

4. PES & EIS

This section refers to the Present Ecological State and Ecological Importance and Sensitivity of the affected watercourse.

4.1 Present Ecological State

4.1.1 PES Methods

Drainage lines are natural channels in which water flows intermittently following rainfall. These are assessed using the Index of Habitat Integrity (IHI; Kleynhans, 1996) which measures the impact of human disturbance on riparian and instream habitats. The IHI is a rapid assessment of the severity of impacts affecting habitat integrity within a defined segment of a watercourse. The method can be applied to both perennial and non-perennial watercourses. The instream impacts considered both before and after the excavation were: water abstraction; flow modification; bed modification; channel modification; physico-chemical modification; inundation; alien macrophytes; and rubbish dumping. The riparian impacts assessed were: vegetation removal; exotic vegetation; bank erosion; channel modification; water abstraction; inundation; flow modification; physico-chemistry. Each of the impacts were given a score based on their degree of modification (1-25; Table 2), along with a confidence rating based on the level of confidence in the score.

Impact Class	Description	Score
None	No discernible impact or the modification is located in a way that has no impact on habitat quality, diversity, size and variability.	0
Small	The modification is limited to very few localities and the impact on habitat quality, diversity, size and variability are also very small.	1-5
Moderate	The modifications are present at a small number of localities and the impact on habitat quality, diversity, size and variability is limited.	6-10
Large	The modification is generally present with a clearly detrimental impact on habitat quality, diversity, size and variability. Large areas are, however, not influenced.	11-15
Serious	The modification is frequently present and the habitat quality, diversity, size and variability in almost the whole of the defined area are affected. Only small areas are not affected.	16-20
Critical	The modification is present overall with a high intensity. The habitat quality, diversity, size and variability in almost the whole of the defined section are influenced detrimentally.	21-25

Table 2. Descriptive classes for assessment of habitat modifications (Kleynhans, 1996)



An IHI class is then determined based on the resulting score which is shown in Table 3. These results provide an indication of the site-specific PES which can be compared to that determined in the desktop PES&EIS (DWS, 2014).

Integrity Class	Description	IHI Score (%)
Α	Natural	> 90
B Largely Natural		80 - 90
С	Moderately Modified	60 – 79
D	Largely Modified	40 – 59
E	Seriously Modified	20 – 39
F	Critically Modified	0 – 19

Table 3. Index of habitat integrity (IHI) classes and descriptions

4.1.2 PES Results

The PES was determined as far as possible without the present excavations for the proposed dam (Pre-excavation) as well as in its present state (Post-excavation). The assessment is applicable for the river reach within the excavated area only and is intended to indicate the degree to which the aquatic ecosystem has been affected by the excavation. The conventional approach to the PES assessment is to assess a longer river reach. However, the excavated area is located at the very upper extent of the watercourse. The pre-excavation PES relied on examination of photographic and video evidence provided by the landowner (D. Bernard), historical aerial and satellite imagery, and the condition of habitat downstream of the excavated area. The stream bed below the excavated site and beyond the extent of sedimentation was narrow (approximately 50 cm wide) with a mixed sand and rock substrate covered by a dense film of diatoms indicating continuous trickle flows (Figure 12). By comparison the stream bed was at least 2 metres wide in the excavated area indicating that sediment had filled in the narrow channel smothering the instream habitat.





Figure 12. Stream bed in the excavated area, and downstream with / without sedimentation as labelled.

The results of the IHI indicate that the PES of the watercourse **declined from a Class A/B (Largely Natural) to a Class E (Seriously Modified)**. Both instream and riparian habitat were seriously impacted, but riparian habitat was most severely modified by the excavation (Table 4).



Habitat Modification	Pre-excavation score	Post- excavation	Notes	
	INSTRE	score		
Water abstraction	0	0	None at present	
Flow	5	10	Flow obstructed by earthworks	
Bed	0	25	Bed characteristics destroyed	
Channel	5	25	Channel characteristics destroyed	
Physico-chemistry	0	15	Increased turbidity following earthworks	
Inundation	0	0	None at present	
Alien macrophytes	0	0	None observed	
Introduced aquatic fauna	0	0	None observed	
Rubbish dumping	0	0	None present	
A, Natural		E, Seriously Modified		
	RIPARI	AN HABITAT		
Vegetation removal	5	25	Complete removal of all vegetation	
Exotic vegetation	15	0	Currently no vegetation, but disturbance will increase aliens	
Bank erosion	0	15	Wide-scale erosion beginning	
Channel modification	0	25	Completely removed channel and vegetation	
Water abstraction	0	0	None at present	
Inundation	0	0	None at present	
Flow modification	0	0	Not affecting riparian zone	
Physico-chemistry	0	0	Not affecting riparian zone	
B, Largely Nat	ural		E, Seriously Modified	

Table 4. Scores determined for the Index of Habitat Integrity pre- and post-excavation.

Excavation for the dam effectively removed all vegetation from the bed, channel and riparian areas. While it is impossible to know what bed and channel characteristics were present prior to the excavation, any features that may have been present were eliminated by the earthworks. Strip excavations were very deep in sections, measuring up to 130 cm in depth (Figure 13). See detailed survey of the present site in Appendix 7.2.







Figure 13. Photos of the site indicating a: the extent of earthworks across the valley effectively eliminating the watercourse channel and bed; b: the lower portion of the excavated area showing the natural vegetation beyond; c: the depth of strip excavations in relation to a soil auger (130 cm), and d: a small area of remnant vegetation on topsoil with some dead pine trees interspersed with indigenous trees and grasses.

4.2 Ecological Importance and Sensitivity

4.2.1 EIS Methods

The Ecological Importance and Sensitivity (EIS) for drainage lines was derived using the methods developed by Department of Water Affairs and Forestry (DWAF; 1999). Ecological Importance of a system is defined as the expression of its importance to the maintenance of ecological diversity and functioning on local as well as broader scales. Ecological sensitivity relates to the system's resilience to disturbance, or its ability to recover from disturbance that has occurred. The EIS rating does not incorporate the PES and therefore indicates the potential importance or sensitivity of a system as could be expected under unimpaired conditions (ie. Pre-excavation). For the assessment both biotic and abiotic factors are considered as follows:

- The presence of rare, endangered or unique aquatic species. This includes species of conservation concern, endemic or isolated species populations, intolerant species and overall species richness;
- Diversity and refuge value of habitat types;
- Sensitivity of the system to changes in flow and related water quality changes;
- Importance of providing functional connectivity between related systems;
- Biological connectivity in the form of migration routes / corridors instream and along riparian zones;
- Protection level of the area where the system is located (e.g. National Park).

These parameters are scored individually and the median score of all variables is calculated to derive an EI and ES category as defined in (Table 5).



Ecological Importance and Sensitivity Categories	General Description	
Very High	Quaternaries/delineations that are considered to be unique on a national or even international level based on unique biodiversity (habitat diversity, species diversity, unique species, rare and endangered species). These rivers (in terms of biota and habitat) are usually very sensitive to flow modifications and have no or only a small capacity for use	
High	Quaternaries/delineations that are considered to be unique on a national scale due to biodiversity (habitat diversity, species diversity, unique species, rare and endangered species). These rivers (in terms of biota and habitat) may be sensitive to flow modifications but in some cases, may have a substantial capacity for use.	
Moderate	Quaternaries/delineations that are considered to be unique on a provincial or local scale due to biodiversity (habitat diversity, species diversity, unique species, rare and endangered species). These rivers (in terms of biota and habitat) are usually not very sensitive to flow modifications and often have a substantial capacity for use.	
Low/Marginal	Quaternaries/delineations that are not unique at any scale. These rivers (in terms of biota and habitat) are generally not very sensitive to flow modifications and usually have a substantial capacity for use.	

Table 5. Ecological Importance and Sensitivity Categories

4.2.2 EIS Results

The EIS was determined to be Moderate (Table 6). The most important aspect of the watercourse is preservation of ecological structure and function of habitat adjoining a Protected Area of conservation significance (Whiskey Creek Nature Reserve). The importance of the watercourse in terms of connectivity is not very high because it is at the headwater of the watercourse and surrounded by modified agricultural lands. In this sense it represents a dead end for migrating wildlife. As a non-perennial system, any biota associated with the watercourse would be well adapted to periodic no flows, and therefore less sensitive to this aspect. The EIS does not however, account for sensitivity to earthworks and clearing, which would negatively affect most biota.

It is not possible to determine whether any rare or endangered species were affected by the clearing and excavation works. Rare and endangered species are also not frequently identified in once-off site visits. The level of confidence in rating the presence of rare, unique, or endangered species at the site is relatively low.



Table 6. Ecological Importance and Sensitivity of the drainage line on portion 17/232, Redford Farm.
--

Determinant	Drainage lines assessed collectively
Presence of Rare & Endangered Species	0 – No species/taxon judged as rare or endangered at a local scale.
Populations of Unique Species	 2 - Taxa judged to be unique at a local scale as they are associated with the riparian habitat and exhibit a different growth form and density.
Intolerant Biota	 A very low proportion of the biota is expected to be only temporarily dependent on flowing water for the completion of their life cycle. Sporadic and seasonal flow events expected to be sufficient.
Species/Taxon Richness	2 – Rated on a local scale
Diversity of Habitat Types or Features	1 - Not significant at any scale
Refuge value of habitat types	2 – Rated on a local scale as it provides a corridor of more dense vegetation allowing movement for wildlife through an increasingly fragmented agricultural landscape.
Sensitivity of habitat to flow changes	 2 – Historically (pre-furrow diversion) the flow would have been more persistent. The lack of aquatic species is not indicative of the expected reference condition, although presently there are unlikely to be species sensitive to reduced flows.
Sensitivity to flow related water quality changes	1 – Streams of a particular size (often "larger") and with habitat types rarely sensitive to water quality change related to flow decreases or increases.
Migration route for instream and riparian biota	2 – The stream delineation is a moderately important link in terms of connectivity for the survival of biota upstream and downstream and is moderately sensitive to modification.
Protection Status	3 – The stream delineation is downstream from a protected area which is important for the conservation of ecological diversity on a regional scale.
EIS Score	1 - MODERATE



5. IMPACT ASSESSMENT

Methods used for the impact assessment are described in Appendix 1. Three broadly grouped impacts were assessed which account for various scenarios which are described as follows:

- 1. Impact of current excavation
- Construction phase
- 2. Impact of continuing with dam construction
 - Construction phase
 - Operational phase
- 3. Impact of decommissioning and rehabilitating the dam
 - Construction phase
 - Operational phase

5.1 Impact of Current Excavation

This section assesses the impacts of the degree to which the excavation at its current state has impacted on the watercourse. This assessment simply considers the impact to the watercourse of excavating the dam basin. To an extent this has been described qualitatively through the comparison of the PES pre- and post-excavation (Section 4.1.2). However, this section will consider specific impacts and how they would have been mitigated through planning retrospectively.

To an extent the impacts of the current excavation could have been mitigated by a more thorough approach to the <u>planning phase</u> in terms of dam sizing, water availability and water sources. Excavations for a dam inherently cause environmental degradation which is difficult to mitigate, which is why minimising the damage through careful siting of the dam with due consideration for environmental sensitivities is important.

Had the current site been selected through an impact assessment of proposed alternatives, the construction phase impact of sedimentation downstream would have been prevented through recommended mitigation measures which are fairly standard (e.g. silt fencing, hay bale check dams).

The impacts of the current excavation are considered in their unmitigated state as minimal mitigation measures were implemented for the current excavation. Typical measures to mitigate the impacts are listed as an indication of how these could have been reduced.

The impact of vegetation removal and excavation of the dam area was considered to be a <u>Moderate Negative</u> impact (Table 7 and Table 8). With limited certainty about the pre-condition of the site and the presence / absence of any sensitive fauna or flora at the site the level of confidence in the assessment of these impacts is moderate.

The specific impact associated with erosion risk and resulting sedimentation of the watercourse downstream in the short-term has been addressed through compilation of the proposed Erosion Control Plan (Confluent Environmental). However, to date (January 2022) this has not been implemented due to lack of approval by the Department of Environmental Affairs and Development Planning (DEA&DP) despite the willingness of landowners and approval by the BGCMA of the plan.



Project phase		Const	ruction	
Impact	Vegeta	tion removal with chainsaws, stump	removal and chipp	ing using heavy machinery.
Description of impact	Death or injury	to ground and tree dwelling biota, de	estruction of indig	enous plants, compaction of soil and
		soil e	rosion.	
Mitigatability	Medium	Mitigation exists and will notably re	educe significance	e of impacts
Potential mitigation Had the dam been proposed through an environmental authorisation process consider alternatives, the minimum footprint of disturbance would have been proposed. Only vegetation within the main basin of the dam would have been recommended for remaining indigenous vegetation would have been excluded from removal. Control of alien trees would not have included stump removal outside of the dam basin as t much soil disturbance on steep slopes of a watercourse. Direct chipping of vegetation in riparian zones would not have been recommended due to presence of slow-moving biota that couldn't escape from branches or could be crushed by heat on the ground. Vegetation clearing is usually specified out of major breeding seasons in Spring and Summer disturbance and injury to biota. 				d have been proposed. ecommended for removal. All other luded from removal. e of the dam basin as this causes too stercourse. recommended due to the possible ould be crushed by heavy machinery
Assessment	Without mitigation		With mitigation	
Nature	Negative	——————————————————————————————————————	Negative	
Duration	On-going	Impact will last between 15 and 20 years	On-going	Impact will last between 15 and 20 years
Extent	Limited	Limited to the site and its immediate surroundings	Limited	Limited to the site and its immediate surroundings
Intensity	Very high	Natural and/ or social functions and/ or processes are majorly altered	Very high	Natural and/ or social functions and/ or processes are majorly altered
Probability	Almost certain / Highly probable	It is most likely that the impact will occur	Almost certain / Highly probable	It is most likely that the impact will
Confidence	Medium	Determination is based on common sense and general knowledge	High	Substantive supportive data exists to verify the assessment
Reversibility	Medium	The affected environment will only recover from the impact with significant intervention	Medium	The affected environment will only recover from the impact with significant intervention
Resource	Medium	The resource is damaged	Medium	The resource is damaged
irreplaceability		irreparably but is represented elsewhere		irreparably but is represented elsewhere
Significance		Moderate - negative		Moderate - negative
Comment on significance				pact cannot be mitigated in
- Burneau or	Not applicable.			

Table 7. Impact of Current Excavation: Vegetation Removal



Project phase		Construction				
Impact		Extensive excavation work using heavy machinery				
Description of impact	Removal of tops	Removal of topsoil, subsoil and rock from a large area killing ground-dwelling biota, creating an erosion risk and habitat loss.				
Mitigatability	Low	Mitigation does not exist; or mitigat	ion will slightly re	educe the significance of impacts		
Potential mitigation		 Had the dam been proposed through an environmental authorisation process, alternative sites would have been considered and the site sensitivity taken into account. The erosion risk due to excavation of the dam basin would have been managed through the installation of silt fences, sand-bag barriers and hay-bale check dams. 				
Assessment		Without mitigation		With mitigation		
Nature	Negative		Negative			
Duration	On-going	Impact will last between 15 and 20 years	On-going	Impact will last between 15 and 20 years		
Extent	Local	Extending across the site and to nearby settlements	Local	Extending across the site and to nearby settlements		
Intensity	Extremely high	Natural and/ or social functions and/ or processes are severely altered	Extremely high	Natural and/ or social functions and/ or processes are severely altered		
Probability	Almost certain / Highly probable	· · ·	Almost certain / Highly probable	It is most likely that the impact will occur		
Confidence	High	Substantive supportive data exists to verify the assessment	High	Substantive supportive data exists to verify the assessment		
Reversibility	Low	The affected environment will not be able to recover from the impact - permanently modified	Low	The affected environment will not be able to recover from the impact - permanently modified		
Resource irreplaceability	Medium	The resource is damaged irreparably but is represented elsewhere	Medium	The resource is damaged irreparably but is represented elsewhere		
Significance		Moderate - negative		Moderate - negative		
Comment on significance	The significance retrospect.	is a "moderate negative" in both case	es because the im	pact cannot be mitigated in		
Cumulative impacts	Not applicable					

Table 8. Impact of Current Excavation: Excavation of the dam

5.2 Impact of Continuing with Dam Construction

Should the proposed dam at the current location be approved to some extent through the WULA and S24G process, then construction of the dam would need to continue. Rehabilitation of disturbed areas outside of the dam basin (e.g. spillway, dam wall, shoreline) would also be required.

Findings of the engineer's report (J. Brink) and hydrology study (J.M. Dabrowski) report that the proposed dam's capacity would be 70 000 m³ which would be sufficient for irrigation of macadamia nuts on the three properties. According to J. Brink's report, the proposed dam would be accommodated by the existing footprint of disturbance with little additional disturbance required.

This section considers the impacts and mitigation measures if the dam is approved and construction goes ahead.

5.2.1 Construction Phase

If construction continues, contractors will commence with earthworks. These impacts can be mitigated to an extent, especially as the work could largely be maintained within the existing footprint of disturbance, which is one of the recommended mitigation measures (Table 9). It is

likely that an additional degree of disturbance will be required to construct the spillway for instance, but this are of disturbance must be kept to a minimum.

	Construction					
Impact		Renewed earthworks to finish constructing the dam				
Description of impact	Soil erosion	Soil erosion, downstream sedimentation, further vegetation loss, extension of disturbance footprint.				
Mitigatability	Medium	Medium Mitigation exists and will notably reduce significance of impacts				
Potential mitigation	• The revised o	lam (including dam wall) must be withi	in the existing ar	ea of disturbance ensuring no further		
		vegetation is rem	oved or disturbe	ed.		
	The footp	rint of the dam includes the spillway w	/hich should also	be included in the existing area of		
		distur	bance.			
	• Demarcate th	e disturbed area with temporary fenci		ape) and ensure all workers know this		
			f disturbance.			
	Construction	vehicle parking and equipment stores				
		area to prevent fuel and material s		-		
	 Access by ve 	hicles must be in and out on one road	this road.	he area of disturbance. Vehicles must		
	• Fence off th	ne watercourse downstream and the w		tream of the excavated area for the		
		duration of construction. These m				
	Remove loo	se soil material from within the dam b				
		oil and topsoil. These must not be mix	-			
	• Until the dam	, wall has been constructed, a large silt	fence must be a	ctively maintained across the outflow		
		d area to prevent sedimentation dow		-		
		plan (Confluent Environmental)				
Assessment		Without mitigation		With mitigation		
Nature	Negative	<u> </u>	Negative	<u> </u>		
Duration	Medium term	Impact will last between 5 and 10	Medium term	Impact will last between 5 and 10		
		vears		vears		
		1		1		
Extent	Local	Extending across the site and to	Local	Extending across the site and to		
Extent	Local	Extending across the site and to nearby settlements	Local	1		
Extent Intensity	Local High	nearby settlements Natural and/ or social functions	Local Moderate	Extending across the site and to nearby settlements Natural and/ or social functions		
		nearby settlements Natural and/ or social functions and/ or processes are notably		Extending across the site and to nearby settlements Natural and/ or social functions and/ or processes are moderately		
Intensity	High	nearby settlements Natural and/ or social functions and/ or processes are notably altered	Moderate	Extending across the site and to nearby settlements Natural and/ or social functions and/ or processes are moderately altered		
	High Certain /	nearby settlements Natural and/ or social functions and/ or processes are notably altered There are sound scientific reasons		Extending across the site and to nearby settlements Natural and/ or social functions and/ or processes are moderately altered The impact has occurred here or		
Intensity	High	nearby settlements Natural and/ or social functions and/ or processes are notably altered There are sound scientific reasons to expect that the impact will	Moderate	Extending across the site and to nearby settlements Natural and/ or social functions and/ or processes are moderately altered The impact has occurred here or elsewhere and could therefore		
Intensity Probability	High Certain / definite	nearby settlements Natural and/ or social functions and/ or processes are notably altered There are sound scientific reasons to expect that the impact will definitely occur	Moderate Probable	Extending across the site and to nearby settlements Natural and/ or social functions and/ or processes are moderately altered The impact has occurred here or elsewhere and could therefore occur		
Intensity	High Certain /	nearby settlements Natural and/ or social functions and/ or processes are notably altered There are sound scientific reasons to expect that the impact will definitely occur Substantive supportive data exists	Moderate	Extending across the site and to nearby settlements Natural and/ or social functions and/ or processes are moderately altered The impact has occurred here or elsewhere and could therefore occur Substantive supportive data exists		
Intensity Probability Confidence	High Certain / definite High	nearby settlements Natural and/ or social functions and/ or processes are notably altered There are sound scientific reasons to expect that the impact will definitely occur Substantive supportive data exists to verify the assessment	Moderate Probable High	Extending across the site and to nearby settlements Natural and/ or social functions and/ or processes are moderately altered The impact has occurred here or elsewhere and could therefore occur Substantive supportive data exists to verify the assessment		
Intensity Probability	High Certain / definite	nearby settlements Natural and/ or social functions and/ or processes are notably altered There are sound scientific reasons to expect that the impact will definitely occur Substantive supportive data exists to verify the assessment The affected environment will not	Moderate Probable	Extending across the site and to nearby settlements Natural and/ or social functions and/ or processes are moderately altered The impact has occurred here or elsewhere and could therefore occur Substantive supportive data exists to verify the assessment The affected environment will only		
Intensity Probability Confidence	High Certain / definite High	nearby settlements Natural and/ or social functions and/ or processes are notably altered There are sound scientific reasons to expect that the impact will definitely occur Substantive supportive data exists to verify the assessment The affected environment will not be able to recover from the impact -	Moderate Probable High	Extending across the site and to nearby settlements Natural and/ or social functions and/ or processes are moderately altered The impact has occurred here or elsewhere and could therefore occur Substantive supportive data exists to verify the assessment The affected environment will only recover from the impact with		
Intensity Probability Confidence	High Certain / definite High	nearby settlements Natural and/ or social functions and/ or processes are notably altered There are sound scientific reasons to expect that the impact will definitely occur Substantive supportive data exists to verify the assessment The affected environment will not	Moderate Probable High	Extending across the site and to nearby settlements Natural and/ or social functions and/ or processes are moderately altered The impact has occurred here or elsewhere and could therefore occur Substantive supportive data exists to verify the assessment The affected environment will only		
Intensity Probability Confidence Reversibility	High Certain / definite High Low	nearby settlements Natural and/ or social functions and/ or processes are notably altered There are sound scientific reasons to expect that the impact will definitely occur Substantive supportive data exists to verify the assessment The affected environment will not be able to recover from the impact - permanently modified	Moderate Probable High Medium	Extending across the site and to nearby settlements Natural and/ or social functions and/ or processes are moderately altered The impact has occurred here or elsewhere and could therefore occur Substantive supportive data exists to verify the assessment The affected environment will only recover from the impact with significant intervention		
Intensity Probability Confidence Reversibility Resource	High Certain / definite High Low	nearby settlements Natural and/ or social functions and/ or processes are notably altered There are sound scientific reasons to expect that the impact will definitely occur Substantive supportive data exists to verify the assessment The affected environment will not be able to recover from the impact - permanently modified The resource is damaged	Moderate Probable High Medium	Extending across the site and to nearby settlements Natural and/ or social functions and/ or processes are moderately altered The impact has occurred here or elsewhere and could therefore occur Substantive supportive data exists to verify the assessment The affected environment will only recover from the impact with significant intervention The resource is damaged		
Intensity Probability Confidence Reversibility Resource	High Certain / definite High Low	nearby settlements Natural and/ or social functions and/ or processes are notably altered There are sound scientific reasons to expect that the impact will definitely occur Substantive supportive data exists to verify the assessment The affected environment will not be able to recover from the impact - permanently modified The resource is damaged irreparably but is represented	Moderate Probable High Medium	Extending across the site and to nearby settlements Natural and/ or social functions and/ or processes are moderately altered The impact has occurred here or elsewhere and could therefore occur Substantive supportive data exists to verify the assessment The affected environment will only recover from the impact with significant intervention The resource is damaged irreparably but is represented		
Intensity Probability Confidence Reversibility Resource irreplaceability	High Certain / definite High Low	nearby settlements Natural and/ or social functions and/ or processes are notably altered There are sound scientific reasons to expect that the impact will definitely occur Substantive supportive data exists to verify the assessment The affected environment will not be able to recover from the impact - permanently modified The resource is damaged irreparably but is represented elsewhere	Moderate Probable High Medium	Extending across the site and to nearby settlements Natural and/ or social functions and/ or processes are moderately altered The impact has occurred here or elsewhere and could therefore occur Substantive supportive data exists to verify the assessment The affected environment will only recover from the impact with significant intervention The resource is damaged irreparably but is represented elsewhere		
Intensity Probability Confidence Reversibility Resource irreplaceability Significance	High Certain / definite High Low	nearby settlements Natural and/ or social functions and/ or processes are notably altered There are sound scientific reasons to expect that the impact will definitely occur Substantive supportive data exists to verify the assessment The affected environment will not be able to recover from the impact - permanently modified The resource is damaged irreparably but is represented elsewhere	Moderate Probable High Medium	Extending across the site and to nearby settlements Natural and/ or social functions and/ or processes are moderately altered The impact has occurred here or elsewhere and could therefore occur Substantive supportive data exists to verify the assessment The affected environment will only recover from the impact with significant intervention The resource is damaged irreparably but is represented elsewhere		

Table 9. Impact	of Continuina with	Dam Construction:	Renewed Earthworks
	o. oo		

Note that the impacts and recommended mitigation measures for 'soil erosion above the highwater mark' (should there be an exposed area above the high-water mark) are identified for the construction phase of renewed dam construction (Table 10 and Figure 14). This indicates that the recommended work must take place prior to operation of the dam. The methods for revegetating and stabilising slopes above the high-water mark area <u>also applicable to</u> <u>vegetating the dam embankment (wall)</u> which will also require stabilisation at this phase of the development.



The extent (if any) of disturbed areas that would be exposed above the high-water mark were unknown at the time of writing, because the dam has not been authorised. However, if the proposed dam as outlined in J. Brink's report is approved, then the disturbed area above the high-water mark is likely to be fairly limited.

Project phase	Construction				
Impact		Soil erosion above the high water mark			
Description of impact	Loosely	Loosely piled soils and rock will erode over time and areas will be colonised by alien vegetation.			
Mitigatability	Medium	Mitigation exists and will notably re	educe significa	nce of impacts	
Potential mitigation	• In excavated • Cover • Seed the s grass), cover v	 Medium Mitigation exists and will notably reduce significance of impacts Once the dam basin and wall have been prepared, any disturbed areas above the high water mark needs to be rehabilitated. In excavated areas replace and compact first the rocky layer then subsoils in all areas above the high wate mark, sloping the material to a 1:3 slope that ties in with the dam basin. Cover the above compacted layer with loose topsoil from the site to a depth of at least 50 cm. Seed the slopes with a grass mixture (Teff, Cynodon dactylon (kweek), Digitaria eriantha (Smuts finger grass), cover with a light mulch, and then nail in overlapping soil saver matting to protect the soil (Methods in Appendix 2). On both sides of the dam two silt fences must be installed along the full length of the 'edge' 			
•		approximately 8 - 10 m apa	irt (methods in		
Assessment Nature	Negativo	Without mitigation	Positive	With mitigation	
Duration	Negative Permanent	Impact may be permanent, or in	Short term	Impact will last between 1 and 5	
Duration	Permanent	excess of 20 years	Short term	years	
Extent	Local	Extending across the site and to	Limited	Limited to the site and its	
	ur-t	nearby settlements	N	immediate surroundings	
Intensity	High	Natural and/ or social functions and/ or processes are notably altered	Negligible	Natural and/ or social functions and/ or processes are negligibly altered	
Probability	Certain /	There are sound scientific reasons	Probable	The impact has occurred here or	
	definite	to expect that the impact will definitely occur		elsewhere and could therefore occur	
Confidence	High	Substantive supportive data exists to verify the assessment	Medium	Determination is based on common sense and general knowledge	
Reversibility	Low	The affected environment will not be able to recover from the impact - permanently modified	Medium	The affected environment will only recover from the impact with significant intervention	
Resource	Medium	The resource is damaged	Medium	The resource is damaged	
irreplaceability		irreparably but is represented elsewhere		irreparably but is represented elsewhere	
Significance		Moderate - negative		Negligible - positive	
Comment on	Mitigation me	-	vement compar	ed to the current state of the disturbed	
significance	area.				
Cumulative impacts	No applicable				





Figure 14. Annotated photo of the impacted area indicating mitigation measures should construction with the dam continue as described in Table 9 and Table 10.

5.2.2 Operational Phase

One of the greater risks likely during the operational phase is that the sloping areas above the high-water mark are at risk of eroding despite the grassy vegetation cover applied during the construction phase (previous section). This impact can be reduced, and the biodiversity value of the dam enhanced, through the establishment of a <u>10 m buffer of indigenous vegetation</u> measured from the edge of the previously excavated area (shown in Figure 15). This will intercept and reduce overland flow from surrounding slopes reducing its impact on previously disturbed slopes.

The plant species that must be actively planted in the buffer zone (not previously disturbed slopes) can be sourced from most indigenous nurseries and are listed in Table 11. The aim is to create a complex and diverse vegetated buffer that provides (a) habitat, (b) improves connectivity and (c) protects the banks from surface runoff that will cause erosion.

Species Name	Common Name						
	Trees						
Ekebergia capensis	Cape Ash						
Halleria lucida	Tree fuchsia						
Osteospermum moniliferum	Bitou						
Searsia undulata	Kuni-bush						
Searsia glauca	Blue kuni-bush						
Buddleja salviifolia	Sagewood						
Buddleja Saligna	False olive						
Tarchonanthus littoralis	Coastal camphorbush						
Virgilia oroboides	Keurboom						
Podocarpus latifolius	Yellowwood						
	Shrubs						

Table 11. Recommended indigenous plant species for active replanting in 10 m buffer zone.



Agathosma recurvifolia Boegoe		
Helichrysum petiolare	Licorice plant	
Psoralea axillaris	Violet-flash fountainbush	
Watsonia knysnana Narrow watsonia		
Selago corymbosa	Stiff bitterbush	
Pelargonium cordifolium	Heartleaf storksbill	
Pelargnoium citronellum	Lemon-scented pelargonium	
	Grasses	
Themeda triandra	Red grass	
Cynodon dactylon	Kweek / Bermuda (use with caution as can be invasive)	
	Groundcover	
Plectranthus fruticosus	Pink fly bush (shade-loving, plant under trees)	
Carprobrotus sp.	Creeping sour fig	

Table 12. Impact of continuing with dam construction: Erosion of previously excavated slopes

Project phase		Оре	ration			
Impact	Erosion of previously excavated slopes					
Description of impact		Historically disturbed soil may be difficult to stabilise and protect from erosion				
Mitigatability	Medium	Mitigation exists and will notably re	educe significa	nce of impacts		
Potential mitigation	 Revegetated slopes above the high-water mark must be actively monitored to ensure a dense cover of >					
	Alien vege pulled or re	 planting recommended indigenous speces, and Passive = not disturbing plants that naturally germ Alien vegetation must be actively removed before it becomes established when it can either be pulled or removed with a tree popper. NO heavy machinery can be used within the bufffer or prevides disturbed area for the purpose of alien removal. Revegetation of the buffer area must be monitored 6-monthly for 3 years by an Environmental C Officer / Aquatic Ecologist. 				
Assessment		Without mitigation		With mitigation		
Nature	Negative		Negative			
Duration	Long term	Impact will last between 10 and 15 years	Short term	Impact will last between 1 and 5 years		
Extent	Limited	Limited to the site and its immediate surroundings	Limited	Limited to the site and its immediate surroundings		
Intensity	Moderate	Natural and/ or social functions and/ or processes are moderately altered	Low	Natural and/ or social functions and/ or processes are somewhat altered		
Probability	Likely	The impact may occur	Unlikely	Has not happened yet but could happen once in the lifetime of the project, therefore there is a possibility that the impact will occur		
Confidence	Low	Judgement is based on intuition	High	Substantive supportive data exists to verify the assessment		
Reversibility	Medium	The affected environment will only recover from the impact with	High	The affected environment will be able to recover from the impact		
Resource	Low	The resource is not damaged	Low	The resource is not damaged		
irreplaceability		irreparably or is not scarce		irreparably or is not scarce		
Significance		Minor - negative		Negligible - negative		
Comment on significance						
Cumulative impacts	Not applicabl	e				





Figure 15. Photo showing the area of disturbance (blue line) and the 10 m buffer of indigenous vegetation that must be actively replanted (red dotted line).

As an instream dam, and with the likelihood of erosion of surrounding areas fairly high, it is possible that the dam may require dredging to remove accumulated silt in the years following construction. While every effort must be made to manage the water quality and surrounding land to reduce this requirement, it could still be necessary. The impacts of dredging dams located close to natural areas (e.g. Whiskey Creek Nature Reserve) can be significant as they become extended habitat for a range of wildlife and plants. This can be mitigated to a Negligible level by implementing the mitigation measures stipulated in Table 13. These guidelines should also be applied when maintaining other dams on the property.



Table 13. Impact of continuing with dam construction: Maintenance involving dredging of silt

Project phase	Operation				
Impact	Maintenance of the dam involving dredging to remove silt				
Description of impact	Disturbance of rehabilitated slopes, disturbance to instream habitat and biota, increasing the dam capacity				
Mitigatability	Medium Mitigation exists and will notably reduce significance of impacts				
Potential mitigation	 Medium [Mitigation exists and will notably reduce significance of impacts Heavy machinery for dredging the dam may only gain access to the basin from the dam wall or from the road indicated in Figure 9. Machines may not drive over previously disturbed and rehabilitated slopes. To minimise the impact of dredging on instream biota (plants and animals) dredging must be conducted mid-winter to avoid the breeding season. Only 60% of vegetation that has established (reeds etc.) can be removed, working from the central bas outwards. Make an effort to rescue any obvious wildlife from disturbance such as frogs. Work should be conducted when the water level is as drawn down as low as possible to minimise increasing suspended sediments in the dam. The dam's original capacity must not be increased in volume, and records of the cubic metres of sedimere removed must be maintained. No trees or large shrubs must be allowed to grow on the dam embankment (wall) as these can lead t 				
	piping erosion and dam wall failure.				
Assessment		Without mitigation		With mitigation	
Nature	Negative		Negative		
Duration	Long term	Impact will last between 10 and 15 years	Short term	Impact will last between 1 and 5 years	
Extent	Limited	Limited to the site and its immediate surroundings	Limited	Limited to the site and its immediate surroundings	
Intensity	High	Natural and/ or social functions and/ or processes are notably altered	Low	Natural and/ or social functions and/ or processes are somewhat altered	
Probability	Almost certain / Highly probable		Probable	The impact has occurred here or elsewhere and could therefore occur	
Confidence	High	Substantive supportive data exists to verify the assessment	High	Substantive supportive data exists to verify the assessment	
Reversibility	Medium	The affected environment will only recover from the impact with significant intervention	Medium	The affected environment will only recover from the impact with significant intervention	
Resource	Medium	The resource is damaged	Medium	The resource is damaged	
irreplaceability		irreparably but is represented elsewhere		irreparably but is represented elsewhere	
Significance		Minor - negative		Negligible - negative	
Comment on significance					
Cumulative impacts	Not applicable				

5.2.2.1 Ecological Reserve

The proposed dam site is in the upper reaches of the catchment for Whiskey Creek. The catchment is small, measuring a total area of 0.14 km² (Confluent Environmental Hydrological Study) Mean Annual Runoff for the catchment is approximately 12 200 m³ per annum which would be stored in the Bernardskloof Dam (if approved) instead of flowing through the system. The classification of the system as a non-perennial, intermittent drainage line means that the associated habitat and biota are less susceptible to increased periods of no flow. The sensitivity of the watercourse downstream of the dam is considered to be low, and able to withstand reduced periods of flow. It is therefore not considered essential to release water to meet the Ecological Reserve.



5.3 Impact of Decommissioning and Rehabilitating the Dam

This section considers the possibility of rehabilitating the excavated area with no dam placed on the site.

The three main activities that would be required would be:

- 1. The replacement and stabilisation of soil (rock, subsoil and topsoil);
- 2. Restoration of the stream bed; and,
- 3. Revegetation of the disturbed area.

The unmitigated impact considers the excavation in its current state, and the mitigated state considers the impacts with recommended rehabilitation measures.

The mitigation measures associated with earthworks required to replace the soil are extensive and will need to be carefully implemented under the supervision of an Environmental Control Officer / Aquatic Ecologist (Table 14). Excavated slopes are very steep, apart from terraced areas making stabilisation of the soil and rock a challenge in this situation. Refer to Appendix 7.2 for a detailed survey of the current area.



Table 14. Impact of decommissioning and rehabilitating the dam: Earthworks to replace soil

Project phase	Decommissioning			
Impact	Earthworks to replace soil			
Description of impact	Er	osion leading to soil loss and sedimer	ntation of the wa	tercourse downstream
Mitigatability	Medium	Mitigation exists and will notably re	educe significan	ce of impacts
Potential mitigation	Construction v Access by vel Fence off the duratior Replace and c (usually yellowi	is the limit o ehicle parking and equipment stores area to prevent fuel and material s nicles must be in and out on one road Figu watercourse downstream and the v of construction. These must be dem compact soils in the order in which th sh colour). Topsoil must be placed ov • Topsoil must be at a depth g of tis extremely important to not mis	f disturbance. must be located pills from enterin l only to reduce f re 9). vetland area upsi varcated 'No-go A ey were remove er the subsoil, bu greater than or e k soil profiles (e.g	the area of disturbance (indicated in tream of the excavated area for the treas' for people and vehicles. ed. ie. rock layer followed by subsoils at the latter must not be compacted. qual to 50 cm.
	• Wor • A large silt fe • The depth of	shape and slope the valley to the nat cuts which channel wate rk must not be conducted during per nce must be established and maintai wi topsoil and final landform must be in c Ecologist using an auger prior to rev	er flow and cause iods of rainfall to ned free of silt fo ork. ndependently as	s, avoiding the creation of ditches and erosion. avoid further disturbance. or the duration of the rehabilitation
Assessment		Without mitigation		With mitigation
Nature	Negative	Without Intigation	Negative	With mitigation
Duration	On-going	Impact will last between 15 and 20 years	Medium term	Impact will last between 5 and 10 years
Extent	Local	Extending across the site and to nearby settlements	Limited	Limited to the site and its immediate surroundings
Intensity	Very high	Natural and/ or social functions and/ or processes are majorly altered	High	Natural and/ or social functions and/ or processes are notably altered
Probability	Highly probable	It is most likely that the impact will occur	Probable	The impact has occurred here or elsewhere and could therefore occur
Confidence	High	Substantive supportive data exists to verify the assessment	Medium	Determination is based on common sense and general knowledge
Reversibility	Low	The affected environment will not be able to recover from the impact - permanently modified		The affected environment will only recover from the impact with significant intervention
Resource irreplaceability	Medium	The resource is damaged irreparably but is represented elsewhere	Medium	The resource is damaged irreparably but is represented elsewhere
Significance		Moderate - negative		Minor - negative
Comment on significance				
Cumulative impacts	Not applicable			

Once the soil has been replaced, the stream bed must be restored to enable the conveyance of flowing water without causing severe erosion and downstream sedimentation. This is unavoidable and expected to some degree but can be mitigated by installing a series of check dams aimed at slowing flows and retaining water for longer periods within the stream. These modifications represent a permanent alteration to the stream bed and channel but will be required if erosion and sedimentation are to be controlled.



Table 15. Impact of decommissioning and rehabilitating the dam: Restoration of the stream bed.

Project phase		Decomr	nissioning		
Impact		Restoration of	the stream bec	ł	
Description of impact		Erosion, habitat loss, and s	edimentation d	lownstream	
Mitigatability	Medium	Mitigation exists and will notably r	educe significa	nce of impacts	
Potential mitigation	 install 4 - 5 gabion check dams equally spaced at intervals along the stream bed (Figure 11). The p to slow and filter flows, and encourage settling of sediment upstream of each check dam. Gabions must be correctly installed on a geotextile such as bidim to prevent erosion from occubeneath and around them. They should be 'anchored in' to the bottom of the valley sides. The final gabion must be located at lower extent of the disturbed area. Cover approximately 40% of the stream bed with cobbles and small rocks (Approx. 30 cm width randomly along the length of the stream bed. 				
Assessment		Without mitigation		With mitigation	
Nature	Negative		Negative		
Duration	Medium term	Impact will last between 5 and 10 years	Short term	Impact will last between 1 and 5 years	
Extent	Local	Extending across the site and to nearby settlements	Limited	Limited to the site and its immediate surroundings	
Intensity	Very high	Natural and/ or social functions and/ or processes are majorly altered	Moderate	Natural and/ or social functions and/ or processes are moderately altered	
Probability	Certain / definite	There are sound scientific reasons to expect that the impact will definitely occur	Probable	The impact has occurred here or elsewhere and could therefore occur	
Confidence	High	Substantive supportive data exists to verify the assessment	High	Substantive supportive data exists to verify the assessment	
Reversibility	Medium	The affected environment will only recover from the impact with significant intervention	Medium	The affected environment will only recover from the impact with significant intervention	
Resource	Medium	The resource is damaged	Medium	The resource is damaged	
irreplaceability		irreparably but is represented elsewhere		irreparably but is represented elsewhere	
Significance		Moderate - negative		Minor - negative	
Comment on significance					
Cumulative impacts	No applicable.				



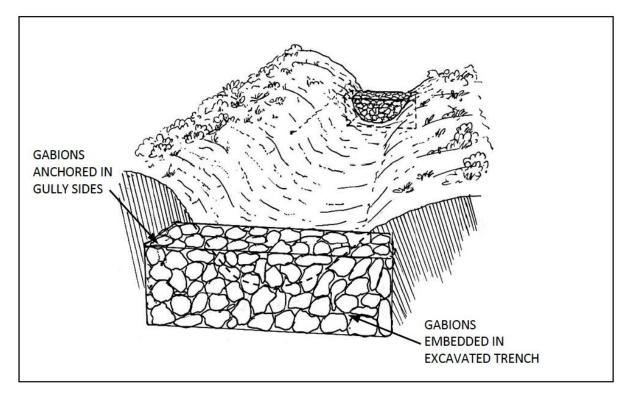


Figure 16. Cross section of recommended gabion check dam excavated into the stream bed to control erosion and slow flow (from Ministry of Environment, Water and Natural Resources, Kenya).

Revegetation of the slopes and stream bed will be required to provide stability to the soil and prevent erosion. This is the primary aim in the short-term, while improving biodiversity of the site would be a longer-term aim. Monitoring of the site is recommended (Table 16) to ensure that rehabilitation efforts are successful and that problematic areas are attended to effectively and proactively. Without successful revegetation, the slopes will undoubtedly erode in areas, causing ongoing degradation of the watercourse. It is therefore crucial that if the decision is made for the excavated area to be rehabilitated that a detailed rehabilitation plan be followed using the mitigation measures in Table 16.



Project phase	Decommissioning			
Impact	Erosion of recently replaced soil			
Description of impact	Without	revegetation, replaced soil will erode ca	using habitat los	s and sedimentation downstream
Mitigatability	Medium	Mitigation exists and will notably re	educe significan	ce of impacts
Potential mitigation	Seed t	ne slopes and stream bed with a grass m	ixture (Italian Ry	egrass, Cynodon dactylon (kweek),
		Digitaria eriantha (Smuts finger g	rass) and cover v	vith a light mulch.
	• On the	e slopes, nail in overlapping soil saver ma	tting to protect	the soil (Methods in Appendix 2).
	• On both si	des of the dam four silt fences must be i	installed parallel	to each other along the full length of
		the disturbed slopes approximately 8	- 10 m apart (M	ethods in Appendix 3).
	Revegetate	d slopes must be actively monitored to	ensure a dense c	over of > 80% of grass. Gaps should be
		actively	reseeded.	
	• A 10 m bu	ffer zone surrounding the area of disturk	oance must be es	stablished and demarcated with basic
		fen	icing.	
	• A combi	nation of active and passive revegetation	n must take place	e in the 10 m buffer zone: Active =
	planting re	commended indigenous speces, and Pass	sive = not disturk	oing indigenous plants that naturally
		germinate (See Table 11	for suitable plan	t species).
	Alien veg	etation must be actively removed before	e it becomes esta	ablished when it can either be hand-
	pulled or re	moved with a tree popper. NO heavy m	•	
		disturbed area for the p	•	
	Revegetation	on of the buffer and previously excavated		
		Environmental Control C		
	Monitorin	g should also take place by the land-own	-	
		address erosion before it		
		eas of the steep banks must be refilled v	• •	u
	light mulch a	nd protected with soil saver mats. The u	se of silt fencing	can be extended to problem areas to
			er protection.	
Assessment	-	Without mitigation		With mitigation
Nature	Negative		Negative	
Duration	On-going	Impact will last between 15 and 20	Medium term	Impact will last between 5 and 10
		years		years
	- · ·			
Extent	Local	Extending across the site and to	Limited	Limited to the site and its
		nearby settlements		immediate surroundings
Extent Intensity	Local Very high	nearby settlements Natural and/ or social functions	Limited High	immediate surroundings Natural and/ or social functions
		nearby settlements Natural and/ or social functions and/ or processes are majorly		immediate surroundings Natural and/ or social functions and/ or processes are notably
Intensity	Very high	nearby settlements Natural and/ or social functions and/ or processes are majorly altered	High	immediate surroundings Natural and/ or social functions and/ or processes are notably altered
	Very high Certain /	nearby settlements Natural and/ or social functions and/ or processes are majorly altered There are sound scientific reasons		immediate surroundings Natural and/ or social functions and/ or processes are notably altered The impact has occurred here or
Intensity	Very high	nearby settlements Natural and/ or social functions and/ or processes are majorly altered There are sound scientific reasons to expect that the impact will	High	immediate surroundings Natural and/ or social functions and/ or processes are notably altered The impact has occurred here or elsewhere and could therefore
Intensity Probability	Very high Certain / definite	nearby settlements Natural and/ or social functions and/ or processes are majorly altered There are sound scientific reasons to expect that the impact will definitely occur	High Probable	immediate surroundings Natural and/ or social functions and/ or processes are notably altered The impact has occurred here or elsewhere and could therefore occur
Intensity	Very high Certain /	nearby settlementsNatural and/ or social functionsand/ or processes are majorlyalteredThere are sound scientific reasonsto expect that the impact willdefinitely occurSubstantive supportive data exists	High	immediate surroundings Natural and/ or social functions and/ or processes are notably altered The impact has occurred here or elsewhere and could therefore occur Determination is based on common
Intensity Probability Confidence	Very high Certain / definite High	nearby settlementsNatural and/ or social functionsand/ or processes are majorlyalteredThere are sound scientific reasonsto expect that the impact willdefinitely occurSubstantive supportive data existsto verify the assessment	High Probable Medium	immediate surroundings Natural and/ or social functions and/ or processes are notably altered The impact has occurred here or elsewhere and could therefore occur Determination is based on common sense and general knowledge
Intensity Probability	Very high Certain / definite	nearby settlementsNatural and/ or social functionsand/ or processes are majorlyalteredThere are sound scientific reasonsto expect that the impact willdefinitely occurSubstantive supportive data existsto verify the assessmentThe affected environment will only	High Probable	immediate surroundings Natural and/ or social functions and/ or processes are notably altered The impact has occurred here or elsewhere and could therefore occur Determination is based on common sense and general knowledge The affected environment will only
Intensity Probability Confidence	Very high Certain / definite High	nearby settlementsNatural and/ or social functionsand/ or processes are majorlyalteredThere are sound scientific reasonsto expect that the impact willdefinitely occurSubstantive supportive data existsto verify the assessmentThe affected environment will onlyrecover from the impact with	High Probable Medium	immediate surroundings Natural and/ or social functions and/ or processes are notably altered The impact has occurred here or elsewhere and could therefore occur Determination is based on common sense and general knowledge The affected environment will only recover from the impact with
Intensity Probability Confidence Reversibility	Very high Certain / definite High Medium	nearby settlementsNatural and/ or social functionsand/ or processes are majorlyalteredThere are sound scientific reasonsto expect that the impact willdefinitely occurSubstantive supportive data existsto verify the assessmentThe affected environment will onlyrecover from the impact withsignificant intervention	High Probable Medium Medium	immediate surroundings Natural and/ or social functions and/ or processes are notably altered The impact has occurred here or elsewhere and could therefore occur Determination is based on common sense and general knowledge The affected environment will only recover from the impact with significant intervention
Intensity Probability Confidence Reversibility Resource	Very high Certain / definite High	nearby settlementsNatural and/ or social functionsand/ or processes are majorlyalteredThere are sound scientific reasonsto expect that the impact willdefinitely occurSubstantive supportive data existsto verify the assessmentThe affected environment will onlyrecover from the impact withsignificant interventionThe resource is damaged	High Probable Medium	immediate surroundings Natural and/ or social functions and/ or processes are notably altered The impact has occurred here or elsewhere and could therefore occur Determination is based on common sense and general knowledge The affected environment will only recover from the impact with significant intervention The resource is damaged
Intensity Probability Confidence Reversibility	Very high Certain / definite High Medium	nearby settlementsNatural and/ or social functionsand/ or processes are majorlyalteredThere are sound scientific reasonsto expect that the impact willdefinitely occurSubstantive supportive data existsto verify the assessmentThe affected environment will onlyrecover from the impact withsignificant interventionThe resource is damagedirreparably but is represented	High Probable Medium Medium	immediate surroundings Natural and/ or social functions and/ or processes are notably altered The impact has occurred here or elsewhere and could therefore occur Determination is based on common sense and general knowledge The affected environment will only recover from the impact with significant intervention The resource is damaged irreparably but is represented
Intensity Probability Confidence Reversibility Resource irreplaceability	Very high Certain / definite High Medium	nearby settlementsNatural and/ or social functionsand/ or processes are majorlyalteredThere are sound scientific reasonsto expect that the impact willdefinitely occurSubstantive supportive data existsto verify the assessmentThe affected environment will onlyrecover from the impact withsignificant interventionThe resource is damagedirreparably but is representedelsewhere	High Probable Medium Medium	immediate surroundings Natural and/ or social functions and/ or processes are notably altered The impact has occurred here or elsewhere and could therefore occur Determination is based on common sense and general knowledge The affected environment will only recover from the impact with significant intervention The resource is damaged irreparably but is represented elsewhere
Intensity Probability Confidence Reversibility Resource irreplaceability Significance	Very high Certain / definite High Medium	nearby settlementsNatural and/ or social functionsand/ or processes are majorlyalteredThere are sound scientific reasonsto expect that the impact willdefinitely occurSubstantive supportive data existsto verify the assessmentThe affected environment will onlyrecover from the impact withsignificant interventionThe resource is damagedirreparably but is represented	High Probable Medium Medium	immediate surroundings Natural and/ or social functions and/ or processes are notably altered The impact has occurred here or elsewhere and could therefore occur Determination is based on common sense and general knowledge The affected environment will only recover from the impact with significant intervention The resource is damaged irreparably but is represented
Intensity Probability Confidence Reversibility Resource irreplaceability Significance Comment on	Very high Certain / definite High Medium	nearby settlementsNatural and/ or social functionsand/ or processes are majorlyalteredThere are sound scientific reasonsto expect that the impact willdefinitely occurSubstantive supportive data existsto verify the assessmentThe affected environment will onlyrecover from the impact withsignificant interventionThe resource is damagedirreparably but is representedelsewhere	High Probable Medium Medium	immediate surroundings Natural and/ or social functions and/ or processes are notably altered The impact has occurred here or elsewhere and could therefore occur Determination is based on common sense and general knowledge The affected environment will only recover from the impact with significant intervention The resource is damaged irreparably but is represented elsewhere
Intensity Probability Confidence Reversibility Resource irreplaceability Significance	Very high Certain / definite High Medium	nearby settlements Natural and/ or social functions and/ or processes are majorly altered There are sound scientific reasons to expect that the impact will definitely occur Substantive supportive data exists to verify the assessment The affected environment will only recover from the impact with significant intervention The resource is damaged irreparably but is represented elsewhere Moderate - negative	High Probable Medium Medium	immediate surroundings Natural and/ or social functions and/ or processes are notably altered The impact has occurred here or elsewhere and could therefore occur Determination is based on common sense and general knowledge The affected environment will only recover from the impact with significant intervention The resource is damaged irreparably but is represented elsewhere

Table 16. Impact of decommissioning and rehabilitating the dam: Erosion of recently replaced soil



6. CONCLUSIONS

Excavations for the dam that was proposed at 17/232 Redford Farm cover an area of about 1.2 ha and have had a significant negative impact on the affected watercourse which is classified as a non-perennial drainage line. This has resulted in a decline in the <u>localised</u> Present Ecological State from a **Class A/B (Largely Natural) to a Class E (Seriously Modified)**.

The dam originally proposed for the site was sized to store water to irrigate macadamia nuts on 5 properties. The landowners have only purchased 3 properties with an area of proposed orchards covering 28 ha. Conclusions from engineering and hydrological studies suggest that 70 000 m³ storage capacity is needed. The proposed water for storage will come from 3 furrow allocations (25 000m³/a), runoff from the catchment (12 200m³/a) and the borehole (69 000 m³/a) which will form part of the Water Use License Application.

Had the correct process for environmental authorisations been followed from the start, an alternative site for an offstream dam would have to have been considered in the process. Offstream dams are preferred storage reservoirs when surface water is not the main source of water as they cause less environmental damage than an instream excavation. However, now that the site has been excavated to such a large extent, it is considered preferable to construct the dam (with revised proportions) in the existing footprint of disturbance. This will ensure that large volumes of disturbed sediment on steep banks which will be difficult to stabilise will be contained within the dam, ensuring they do not move downstream.

Furthermore, it could be possible to divert the surface runoff from the small catchment through the dam from the bottom release pipe as indicated in the dam engineer study. Essentially creating an offstream dam from a surface runoff perspective. However, this option would result in a slight deficit in the maximum irrigation requirements. If this option is considered, then a surface release of water is preferable to a bottom release given that water quality in the hypolimnion (deep layer of dam water) is frequently oxygen-depleted with elevated iron and manganese. This can be achieved with installation of a floating intake with a flexible pipe connected to the bottom outlet.

Impacts in terms of the Ecological Reserve are not considered major because: 1) the dam is located at the very top of the stream system, and 2) the watercourse downstream is non-perennial and aquatic life are therefore accustomed to periods of low / no flow. The primary ecological function of the watercourse is therefore to deliver flows to downstream catchments which are more perennial in nature. In terms of volumes however, these are considered to be low in terms of the overall contribution of the local catchment at only 25% loss due to the dam (Confluent Environmental Hydrology Report).

Rehabilitation of the excavated area (decommissioning the dam) will not be an easy task, and even with the rigorous implementation of mitigation measures recommended in this report is likely to have failures which would require ongoing monitoring and maintenance. This is because the surrounding slopes are steep (See Appendix 7.2) and a lot of material (soil and rock) has been destabilised and moved. A concerted and sustained effort is necessary to reduce downstream impacts however, as the site is located within a FEPA and Ecological Support Area and is located upstream of a Protected Area.



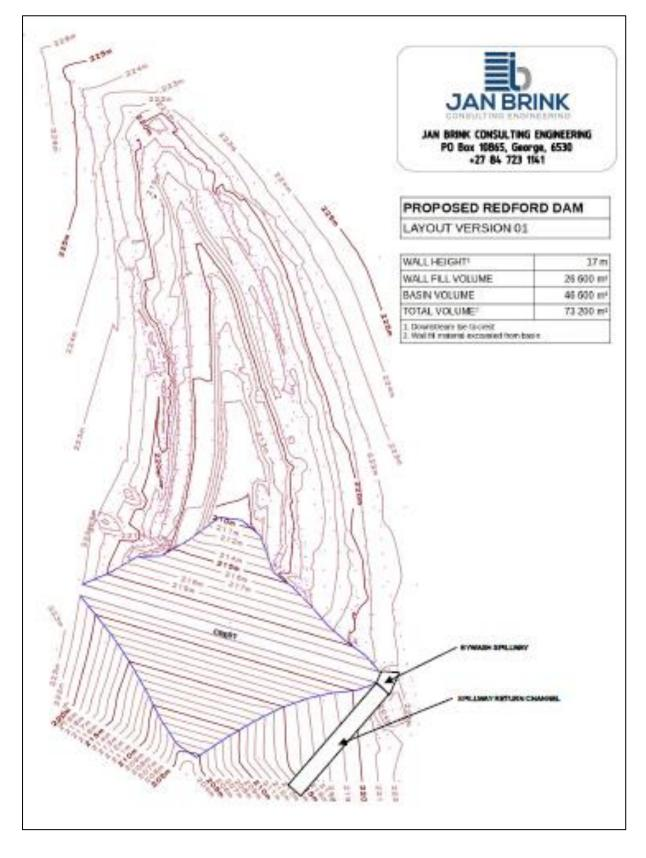
If part or all of the excavated area is used for the dam, this leaves less area that requires rehabilitation (above the high-water mark), and reduces the risk of sedimentation downstream, as eroded sediment will largely be retained within the dam basin.

Given these considerations it is concluded that a dam with proportions informed by the hydrological and engineering study be considered for approval within the footprint of disturbance. In this instance, all mitigation measures explained for this scenario must be fully implemented to rehabilitate degraded areas and prevent further habitat loss and degradation.



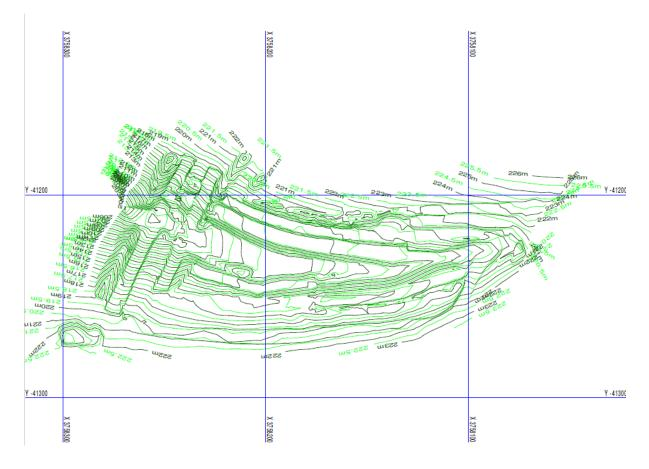
7. APPENDICES

7.1 Proposed dam design (Jan Brink)





7.2 Survey of the current dam site



7.3 Impact assessment methods

Criteria are ascribed for each predicted impact. These include the intensity (size or degree scale), which also includes the type of impact, being either a positive or negative impact; the duration (temporal scale); and the extent (spatial scale), as well as the probability (likelihood). The methodology is quantitative, whereby professional judgement is used to identify a rating for each criterion based on a seven-point scale (Table 17) and the significance is autogenerated using a spreadsheet through application of the calculations.

For each predicted impact, certain criteria are applied to establish the likely **significance** of the impact, firstly in the case of no mitigation being applied and then with the most effective mitigation measure(s) in place.

These criteria include the **intensity** (size or degree scale), which also includes the **nature** of impact, being either a positive or negative impact; the **duration** (temporal scale); and the **extent** (spatial scale). These numerical ratings are used in an equation whereby the **consequence** of the impact can be calculated. Consequence is calculated as follows:

Consequence = type x (intensity + duration + extent)

To calculate the significance of an impact, the **probability** (or likelihood) of that impact occurring is applied to the consequence.

Significance = consequence x probability



Depending on the numerical result, the impact would fall into a significance category as negligible, minor, moderate or major, and the type would be either positive or negative.

Criteria	Numeric	Category	Description		
	Rating				
Duration	1	Immediate	Impact will self-remedy immediately		
	2	Brief	Impact will not last longer than 1 year		
	3	Short term	Impact will last between 1 and 5 years		
	4	Medium term	Impact will last between 5 and 10 years		
	5	Long term	Impact will last between 10 and 15 years		
	6	On-going	Impact will last between 15 and 20 years		
	7	Permanent	Impact may be permanent, or in excess of 20 years		
	1	Very limited	Limited to specific isolated parts of the site		
Extent	2	Limited	Limited to the site and its immediate surroundings		
	3	Local	Extending across the site and to nearby settlements		
ш	4	Municipal area	Impacts felt at a municipal level		
	5	Regional	Impacts felt at a regional level		
	6	National	Impacts felt at a national level		
	7	International	Impacts felt at an international level		
	1	Negligible	Natural and/ or social functions and/ or		
	-		processes are negligibly altered		
	2	Very low	Natural and/ or social functions and/ or		
	-	•	processes are slightly altered		
	3	Low	Natural and/ or social functions and/ or		
iity		Madanata	processes are somewhat altered		
su	4	Moderate	Natural and/ or social functions and/ or		
Intensity	E	Liah	processes are moderately altered		
-	5	High	Natural and/ or social functions and/ or processes are notably altered		
	6	Very high	Natural and/ or social functions and/ or		
			processes are majorly altered		
	7	Extremely high	Natural and/ or social functions and/ or		
			processes are severely altered		
	1	Highly unlikely / None	Expected never to happen		
	2	Rare /	Conceivable, but only in extreme		
		improbable	circumstances, and/or might occur for this		
Probability			project although this has rarely been known to result elsewhere		
	3	Unlikely	Has not happened yet but could happen once in the lifetime of the project, therefore there is		
		Dreheble	a possibility that the impact will occur		
	4	Probable	Has occurred here or elsewhere and could therefore occur		
	5	Likely	The impact may occur		
	6	Almost certain / Highly probable	It is most likely that the impact will occur		
	7	Certain / Definite	There are sound scientific reasons to expect that the impact will definitely occur		

Table 17.	Assessment	criteria fo	r the ev	aluation o	of impacts
10010 111	,	ontonia io		andadion	or impacto



When assessing impacts, broader considerations are also considered. These include the level of confidence in the assessment rating; the reversibility of the impact; and the irreplaceability of the resource as set out in (Table 18, Table 19, Table 20), respectively.

Table 18. Definition of confidence ratings.

Category	Description	
Low	Judgement is based on intuition	
Medium	Determination is based on common sense and general knowledge	
High	Substantive supportive data exists to verify the assessment	

Table 19. Definition of reversibility ratings.

Category	Description
Low	The affected environment will not be able to recover from the impact - permanently modified
Medium	The affected environment will only recover from the impact with significant intervention
High	The affected environmental will be able to recover from the impact

Table 20. Definition of irreplaceability ratings.

Category	Description
Low	The resource is not damaged irreparably or is not scarce
Medium	The resource is damaged irreparably but is represented elsewhere

7.4 Soil saver matting and revegetation

Between the silt fences described in the section below, soil will be vulnerable to erosion and must be stabilised. A combination of temporary vegetation cover and soil matting will be used (Figure 17). The following steps must be taken.

- Lightly rake over the soil to create a uniform surface.
- Seed the areas between silt fences with a cover of weed-free grass mix consisting of rye grass, *Cynodon dactylon* and *Digitaria eriantha* purchased from a registered supplier (e.g. Agricol). These grasses will rapidly provide cover and stabilise the soil. The seeding rate should be 20 -30 kg / ha. Seed should be scattered as uniformly as possible to prevent clumping, and the silt fences should be avoided as seed will probably collect along these lines anyway.
- The seeded area must be covered in a **light mulch (1-2cm deep**). This can consist of shredded woody material but must not be wood chips. <u>Chipped alien vegetation is not suitable as it will contain seeds of alien vegetation.</u>
- Cover the seeded and mulched slops with a rolled erosion control product (such as jute, coir or straw matting). Preferably a natural (vs. man-made), bio-degradable product should be used. The use of a jute geotextile called *Soilsaver* is recommended. It is available from Kaytech in Port Elizabeth and in Cape Town.





Figure 17. Images of installed soil saver matting and silt fences several weeks after installation.

The role of the erosion control matting is not to provide long-term protection for slopes from erosion, but to protect the soil surface until vegetation can establish and become the permanent stabilising feature. The slope should be seeded and mulched, and then covered with erosion control matting which will remain in place until the vegetation has established.

Matting should be overlapped by about 10cm and secured using wooden stakes along the edges. Terminal ends of the matting can also be staked or buried in an anchor trench.

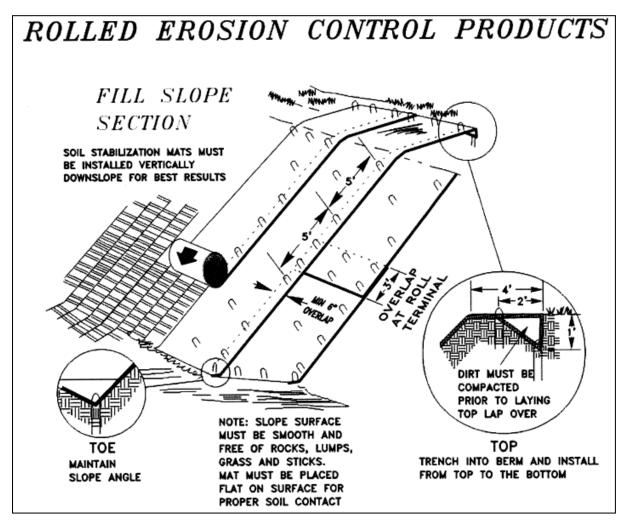


Figure 18. Example of methods recommended to install erosion control matting on sloping areas that require revegetation (Source: Department of Environmental Protection, West Virginia)

7.5 Silt fencing

Proper installation of soil erosion control fences is necessary for them to be effective. At least 2 silt fences approximately 8 - 10 m apart must be installed above the high-water mark of the proposed dam as per Figure 14. These guidelines must be followed:

- Geotextile fences must be installed perpendicular to the direction of water flow and along a line of uniform elevation or contour. In other words they <u>should not</u> waiver up and down the slope, but should be in a straight line across the slope. If this guideline is not followed, water will flow along the fence to the lowest point creating stress and potential collapse at this point;
- Use synthetic UV resistant geotextile fabric able to withstand at least 6 months of sun exposure. The product *Grassfence* (available from Kaytech) is specifically made for this application and is available in rolls 500mm and 700mm wide. The material must be able to allow water to move through it, so materials like bidim are not suitable, but 70-80% shadecloth can be used if necessary;



- Silt fences can be staked using wooden stakes. Metal droppers are preferable but <u>will</u> be stolen. The stakes should be arranged in straight lines across the area to be rehabilitated, at most 3m apart and firmly driven into the ground. A steel wire along the top of the stakes and also along the ground must then be secured and to which the geotextile is fastened, <u>top and bottom;</u>
- A 250 to 350 cm wide and 10 cm deep trench must be dug upslope of the location of the fence and the bottom half of the geotextile then laid into the trench;
- The trench must be backfilled and the soil compacted over the geotextile;
- The height of the silt fence should be between 20 and 30 cm;
- The distance between silt fences should be 8-10m. This results in 4 silt fences at the site, with the lowest one following the line of the lowest uncleared vegetation;
- Geotextile should be in a continuous roll to avoid joins which weaken the structure. Where joins are unavoidable both fabric ends should be wound around stakes to prevent it from unravelling (See Figure 20);
- Terminal ends of the silt fence should run slightly uphill to prevent runoff from going around the ends of the fences.
- Silt fences will be removed once vegetation has established on exposed areas.



Figure 19. Installation of the soil erosion control fence. A: Installing the standards and wires and preparing the trench. B: Fitting the geotextile, tying it on with wire. C: Filling in the trench over the geotextile. D: Applying a mulch against the completed fence (Photos courtesy Ken Coetzee).



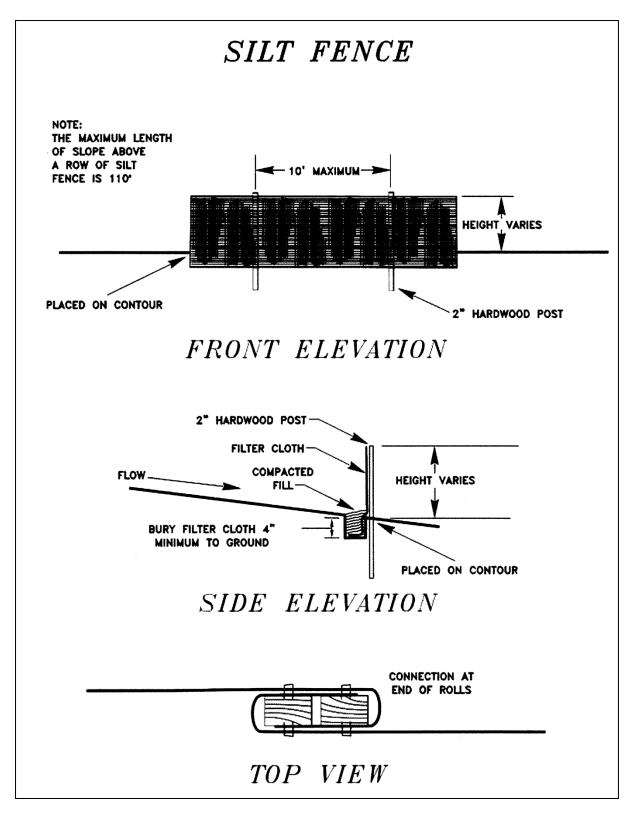


Figure 20. Example of methods recommended to install silt fencing (Measurements in inches; Source: Department of Environmental Protection, West Virginia)



8. REFERENCES

DWS (Department of Water and Sanitation) (2014) A desktop assessment of the present ecological state and ecological sensitivity per sub-quaternary reaches for secondary catchments in South Africa. RQIS-RDM:

http://www.dwa.gov.za/iwqs/rhp/eco/peseismodel.aspx accessed on 31 August 2021.

Kleynhans, C.J. (1996) A qualitative procedure for the assessment of the habitat integrity status of the Luvuvhu River (Limpopo system, South Africa). *Journal of Aquatic Ecosystem Health* 5: 41-54

Nel, J.L., Driver, A., Strydom, W.F., Maherry, A., Peterson, C., Hill, L., Roux, D.J., Nienaber, S., van Deventer, H., Swartz, E. and Smith-Adao, L.B. (2011) *Atlas of freshwater ecosystem priority areas in South Africa: Maps to support sustainable development of water resources.* Water Research Commission Report No. TT 500/11.

Ollis, D.J., Snaddon, C.D., Job, N.M. & Mbona, N. 2013. Classification System for Wetlands and other Aquatic Ecosystems in South Africa. User Manual: Inland Systems. *SANBI Biodiversity Series* 22. South African National Biodiversity Institute, Pretoria.

South African National Biodiversity Institute (2006-2018). The Vegetation Map of South Africa, Lesotho and Swaziland, Mucina, L., Rutherford, M.C. and Powrie, L.W. (Editors), Online, http://bgis.sanbi.org/Projects/Detail/186, Version 2018.

