SCREENING REPORT FOR AN ENVIRONMENTAL AUTHORIZATION AS REQUIRED BY THE 2014 EIA REGULATIONS – PROPOSED SITE ENVIRONMENTAL SENSITIVITY

EIA Reference number: N/A

Project name: RE/1627
Project title: RE/1627

Date screening report generated: 06/11/2022 11:53:02

Applicant: Clifford Elion

Compiler: Eco Route - Janet Ebersohn

Compiler signature:

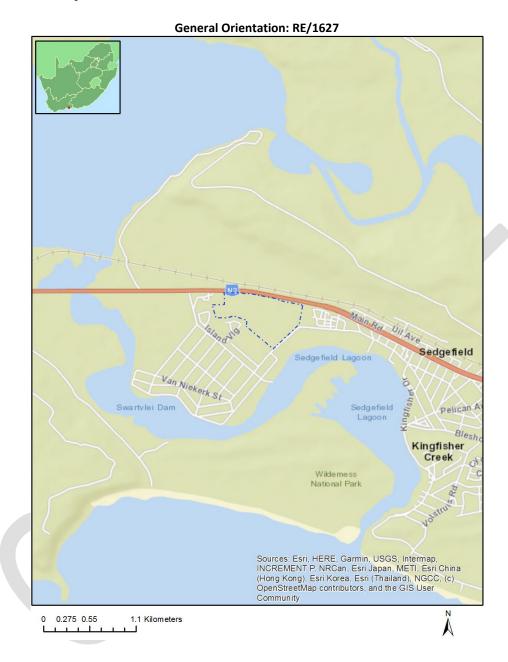
Application Category: Any activities within or close to a watercourse

Table of Contents

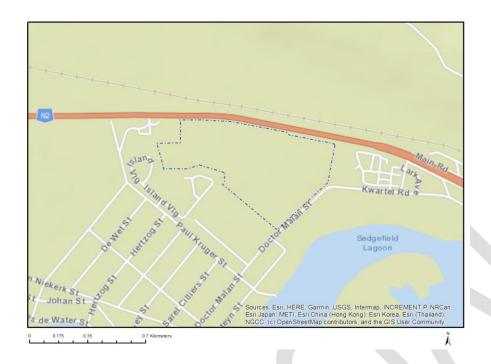
F	Proposed Project Location	3
	Orientation map 1: General location	3
N	Лар of proposed site and relevant area(s)	4
	Cadastral details of the proposed site	4
	Wind and Solar developments with an approved Environmental Authorisation or applications under consideration within 30 km of the proposed area	4
	Environmental Management Frameworks relevant to the application	5
E	nvironmental screening results and assessment outcomes	5
	Relevant development incentives, restrictions, exclusions or prohibitions	5
	Map indicating proposed development footprint within applicable development incentive, estriction, exclusion or prohibition zones	
	Proposed Development Area Environmental Sensitivity	
	Specialist assessments identified	
F	Results of the environmental sensitivity of the proposed area.	10
	MAP OF RELATIVE AGRICULTURE THEME SENSITIVITY	
	MAP OF RELATIVE ANIMAL SPECIES THEME SENSITIVITY	11
	MAP OF RELATIVE AQUATIC BIODIVERSITY THEME SENSITIVITY	12
	MAP OF RELATIVE ARCHAEOLOGICAL AND CULTURAL HERITAGE THEME SENSITIVITY	13
	MAP OF RELATIVE CIVIL AVIATION THEME SENSITIVITY	14
	MAP OF RELATIVE DEFENCE THEME SENSITIVITY	15
	MAP OF RELATIVE PALEONTOLOGY THEME SENSITIVITY	4.0
		16
	MAP OF RELATIVE PLANT SPECIES THEME SENSITIVITY	

Proposed Project Location

Orientation map 1: General location



Map of proposed site and relevant area(s)



Cadastral details of the proposed site

Property details:

No	Farm Name	Farm/ Erf No	Portion	Latitude	Longitude	Property Type
1	SEDGEFIELD	1627	0	34°0'41.23S	22°47'11.18E	Erven

Development footprint¹ vertices: No development footprint(s) specified.

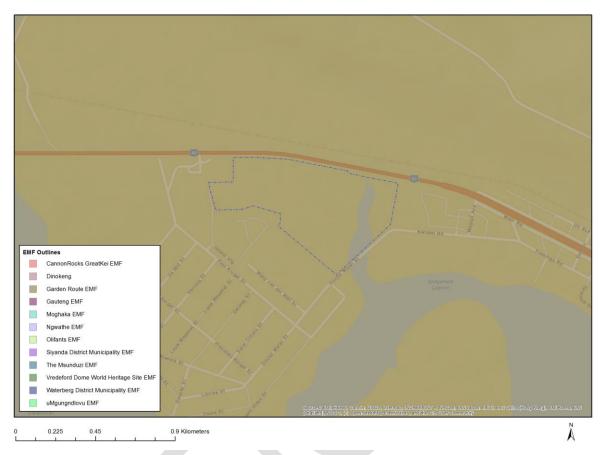
Wind and Solar developments with an approved Environmental Authorisation or applications under consideration within 30 km of the proposed area

No nearby wind or solar developments found.

Page 4 of 18

¹ "development footprint", means the area within the site on which the development will take place and incudes all ancillary developments for example roads, power lines, boundary walls, paving etc. which require vegetation clearance or which will be disturbed and for which the application has been submitted.

Environmental Management Frameworks relevant to the application



Environmen	LINK
tal	
Manageme	
nt	
Framework	
Garden Route EMF	https://screening.environment.gov.za/ScreeningDownloads/EMF/gardenroute_fi_nalreport.pdf

Environmental screening results and assessment outcomes

The following sections contain a summary of any development incentives, restrictions, exclusions or prohibitions that apply to the proposed development site as well as the most environmental sensitive features on the site based on the site sensitivity screening results for the application classification that was selected. The application classification selected for this report is:

Any activities within or close to a watercourse.

Relevant development incentives, restrictions, exclusions or prohibitions

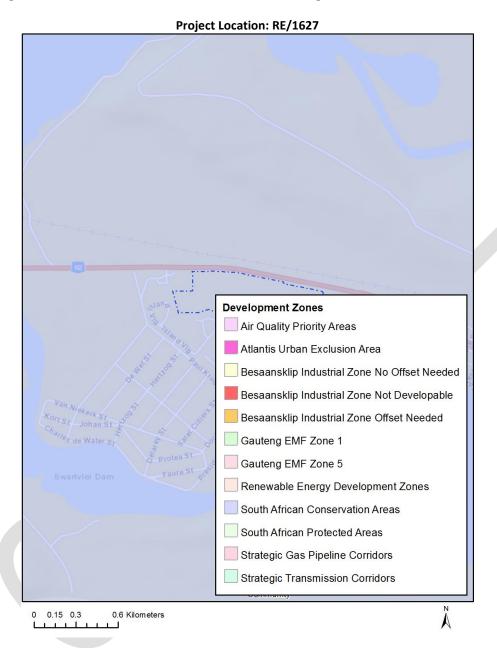
The following development incentives, restrictions, exclusions or prohibitions and their implications that apply to this site are indicated below.

Incenti Implication

ve, restricti on or prohibi tion	
South African Protecte d Areas	https://screening.environment.gov.za/ScreeningDownloads/DevelopmentZones/SAPA D OR 2022 Q2 Metadata.pdf
South African Conserva tion Areas	https://screening.environment.gov.za/ScreeningDownloads/DevelopmentZones/SACA D_OR_2022_Q2_Metadata.pdf



Map indicating proposed development footprint within applicable development incentive, restriction, exclusion or prohibition zones



Proposed Development Area Environmental Sensitivity

The following summary of the development site environmental sensitivities is identified. Only the highest environmental sensitivity is indicated. The footprint environmental sensitivities for the proposed development footprint as identified, are indicative only and must be verified on site by a suitably qualified person before the specialist assessments identified below can be confirmed.

Theme	Very High sensitivity	High sensitivity	Medium sensitivity	Low sensitivity
Agriculture Theme		Х		
Animal Species Theme		Х		

Page 7 of 18

<u>Disclaimer applies</u>
06/11/2022

Aquatic Biodiversity Theme	X			
Archaeological and Cultural				Х
Heritage Theme				
Civil Aviation Theme		Х		
Defence Theme				Χ
Paleontology Theme			Χ	
Plant Species Theme			Х	
Terrestrial Biodiversity Theme	Х			

Specialist assessments identified

Based on the selected classification, and the environmental sensitivities of the proposed development footprint, the following list of specialist assessments have been identified for inclusion in the assessment report. It is the responsibility of the EAP to confirm this list and to motivate in the assessment report, the reason for not including any of the identified specialist study including the provision of photographic evidence of the site situation.

N	Special	Assessment Protocol
О	ist	
	assess	
	ment	
1	Landsca pe/Visua I Impact Assessm ent	https://screening.environment.gov.za/ScreeningDownloads/AssessmentProtocols/Gazetted General Requirement Assessment Protocols.pdf
2	Archaeol ogical and Cultural Heritage Impact Assessm ent	https://screening.environment.gov.za/ScreeningDownloads/AssessmentProtocols/Gazetted General Requirement Assessment Protocols.pdf
3	Palaeont ology Impact Assessm ent	https://screening.environment.gov.za/ScreeningDownloads/AssessmentProtocols /Gazetted General Requirement Assessment Protocols.pdf
4	Terrestri al Biodiver sity Impact Assessm ent	https://screening.environment.gov.za/ScreeningDownloads/AssessmentProtocols/Gazetted Terrestrial Biodiversity Assessment Protocols.pdf
5	Aquatic Biodiver sity Impact Assessm ent	https://screening.environment.gov.za/ScreeningDownloads/AssessmentProtocols/Gazetted Aquatic Biodiversity Assessment Protocols.pdf
6	Hydrolo gy Assessm ent	https://screening.environment.gov.za/ScreeningDownloads/AssessmentProtocols/Gazetted General Requirement Assessment Protocols.pdf
7	Socio- Economi c	https://screening.environment.gov.za/ScreeningDownloads/AssessmentProtocols/Gazetted General Requirement Assessment Protocols.pdf

Page 8 of 18

<u>Disclaimer applies</u>

06/11/2022

	Assessm ent	
8	Plant Species Assessm ent	https://screening.environment.gov.za/ScreeningDownloads/AssessmentProtocols/Gazetted_Plant_Species_Assessment_Protocols.pdf
9	Animal Species Assessm ent	https://screening.environment.gov.za/ScreeningDownloads/AssessmentProtocols/Gazetted Animal Species Assessment Protocols.pdf



Results of the environmental sensitivity of the proposed area.

The following section represents the results of the screening for environmental sensitivity of the proposed site for relevant environmental themes associated with the project classification. It is the duty of the EAP to ensure that the environmental themes provided by the screening tool are comprehensive and complete for the project. Refer to the disclaimer.

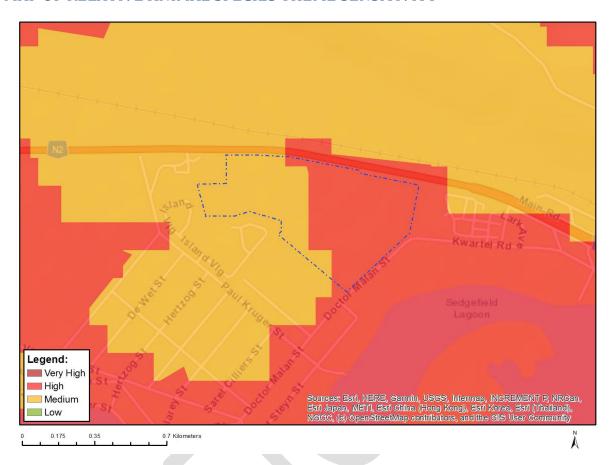
MAP OF RELATIVE AGRICULTURE THEME SENSITIVITY



Very High sensitivity	High sensitivity	Medium sensitivity	Low sensitivity
	X		

Sensitivity	Feature(s)
High	Land capability;09. Moderate-High/10. Moderate-High
Medium	Land capability;06. Low-Moderate/07. Low-Moderate/08. Moderate

MAP OF RELATIVE ANIMAL SPECIES THEME SENSITIVITY

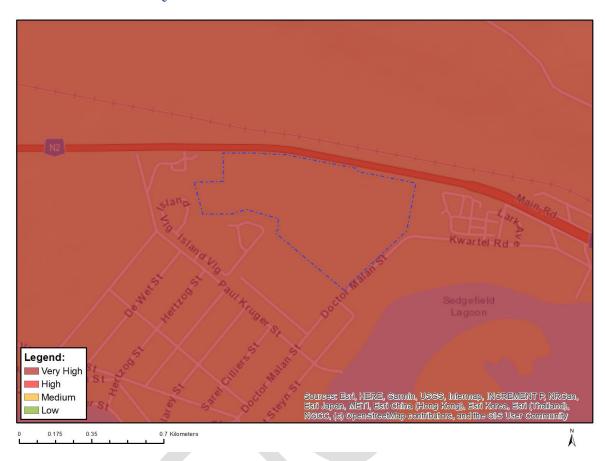


Where only a sensitive plant unique number or sensitive animal unique number is provided in the screening report and an assessment is required, the environmental assessment practitioner (EAP) or specialist is required to email SANBI at eiadatarequests@sanbi.org.za listing all sensitive species with their unique identifiers for which information is required. The name has been withheld as the species may be prone to illegal harvesting and must be protected. SANBI will release the actual species name after the details of the EAP or specialist have been documented.

Very High sensitivity	High sensitivity	Medium sensitivity	Low sensitivity
	X		

Sensitivity	Feature(s)
High	Aves-Circus ranivorus
High	Aves-Circus maurus
High	Aves-Hydroprogne caspia
High	Aves-Bradypterus sylvaticus
High	Aves-Gorsachius leuconotus
Medium	Aves-Stephanoaetus coronatus
Medium	Aves-Neotis denhami
Medium	Mammalia-Chlorotalpa duthieae
Medium	Sensitive species 8
Medium	Invertebrate-Aneuryphymus montanus

MAP OF RELATIVE AQUATIC BIODIVERSITY THEME SENSITIVITY



Very High sensitivity	High sensitivity	Medium sensitivity	Low sensitivity
X			

Feature(s)
Aquatic CBAs
Strategic water source area
Wetlands and Estuaries
Freshwater ecosystem priority area quinary catchments

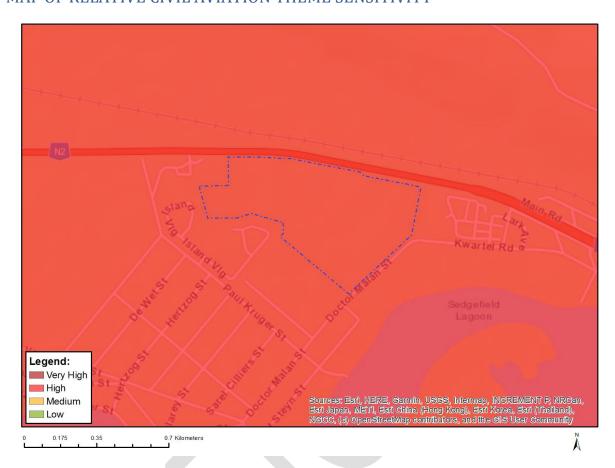
MAP OF RELATIVE ARCHAEOLOGICAL AND CULTURAL HERITAGE THEME SENSITIVITY



Very High sensitivity	High sensitivity	Medium sensitivity	Low sensitivity
			Χ

Sensitivity	Feature(s)	
Low	Low sensitivity	

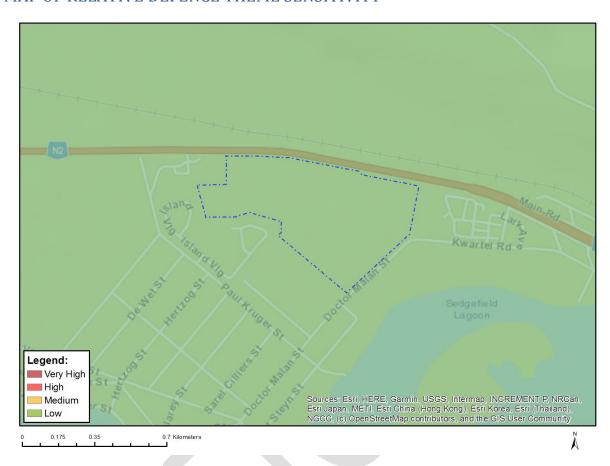
MAP OF RELATIVE CIVIL AVIATION THEME SENSITIVITY



Very High sensitivity	High sensitivity	Medium sensitivity	Low sensitivity
	X		

Sensitivity	Feature(s)
High	Within 8 km of other civil aviation aerodrome

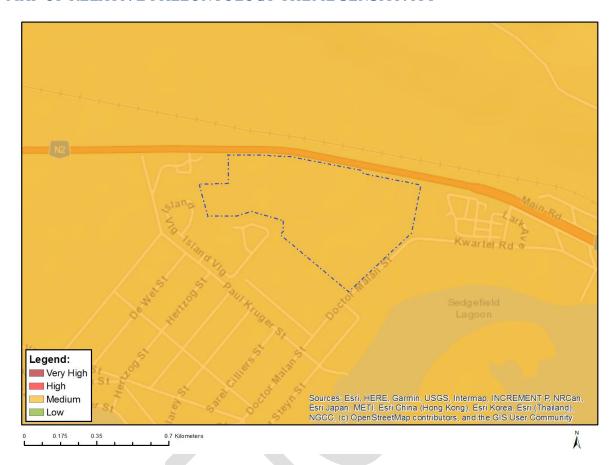
MAP OF RELATIVE DEFENCE THEME SENSITIVITY



Very High sensitivity	High sensitivity	Medium sensitivity	Low sensitivity
			Χ

Sensitivity	Feature(s)
Low	Low Sensitivity

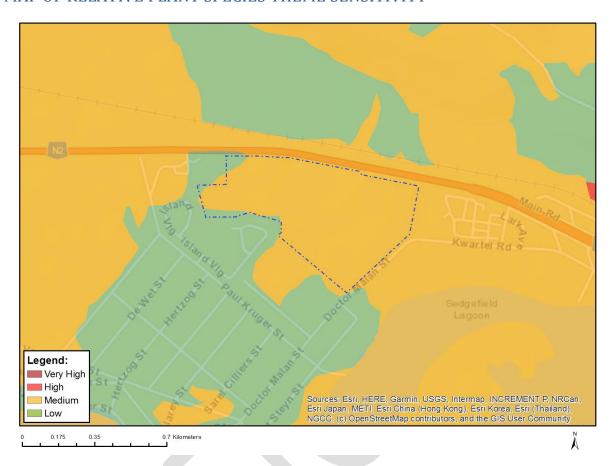
MAP OF RELATIVE PALEONTOLOGY THEME SENSITIVITY



Very High sensitivity	High sensitivity	Medium sensitivity	Low sensitivity
		Х	

Sensitivity	Feature(s)
Medium	Features with a Medium paleontological sensitivity

MAP OF RELATIVE PLANT SPECIES THEME SENSITIVITY



Where only a sensitive plant unique number or sensitive animal unique number is provided in the screening report and an assessment is required, the environmental assessment practitioner (EAP) or specialist is required to email SANBI at eiadatarequests@sanbi.org.za listing all sensitive species with their unique identifiers for which information is required. The name has been withheld as the species may be prone to illegal harvesting and must be protected. SANBI will release the actual species name after the details of the EAP or specialist have been documented.

Very High sensitivity	High sensitivity	Medium sensitivity	Low sensitivity
		Х	

Sensitivity	Feature(s)		
Low	Low Sensitivity		
Medium	Lampranthus fergusoniae		
Medium	Lampranthus pauciflorus		
Medium	Lebeckia gracilis		
Medium	Wahlenbergia polyantha		
Medium	Selago burchellii		
Medium	Selago villicaulis		
Medium	Pentameris barbata subsp. orientalis		
Medium	Erica chloroloma		
Medium	Erica glandulosa subsp. fourcadei		
Medium	Hermannia lavandulifolia		
Medium	Sensitive species 657		
Medium	Sensitive species 1032		

Medium	Cotula myriophylloides
Medium	Agathosma muirii
Medium	Acmadenia alternifolia
Medium	Muraltia knysnaensis
Medium	Nanobubon hypogaeum
Medium	Sensitive species 800
Medium	Erica glumiflora
Medium	Sensitive species 500
Medium	Sensitive species 763
Medium	Zostera capensis

MAP OF RELATIVE TERRESTRIAL BIODIVERSITY THEME SENSITIVITY



Very High sensitivity	High sensitivity	Medium sensitivity	Low sensitivity
Х			

Sensitivity	Feature(s)
Very High	Ecological support area 2
Very High	FEPA Subcatchments
Very High	Strategic Water Source Areas