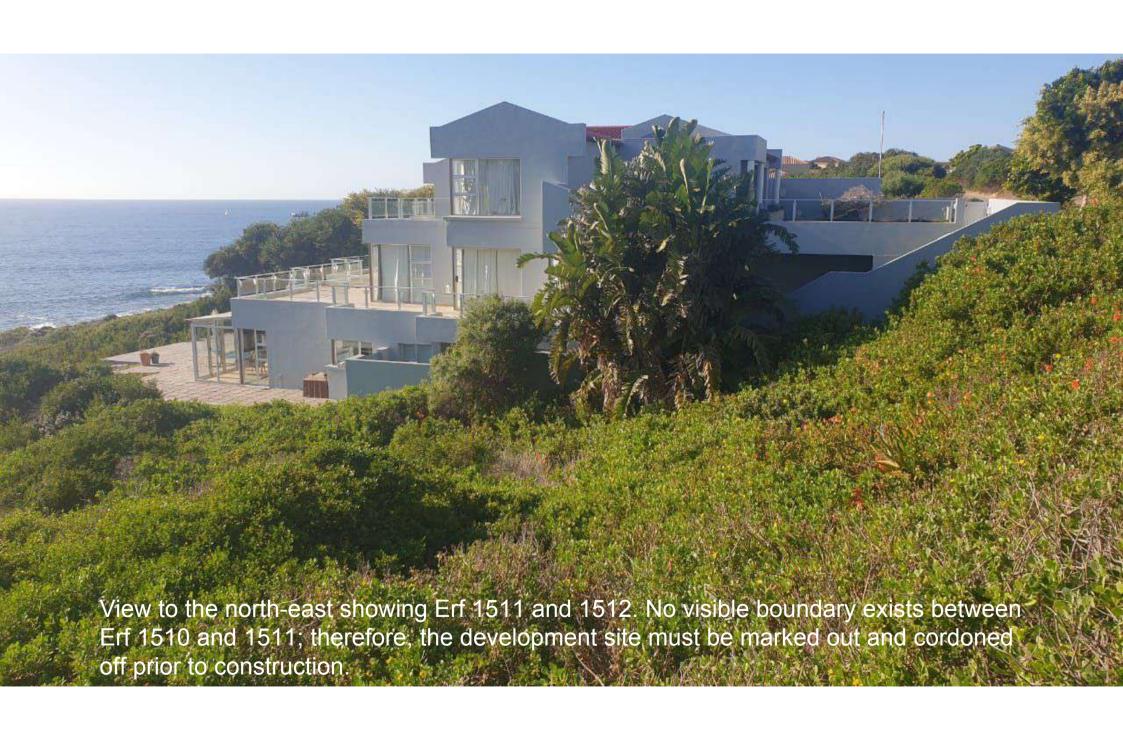


View north-west of Erf 1510. Erf 1509 can be seen to left.




Secondary dune thicket is present on the site.






View to the west showing secondary dune thicket vegetation on the proposed site.



Vegetation connecting Erf 1510 and Erf 1511



Photograph showing the varying graident of the site.