WILDERNESS ERF 2003

(WILDERNESS SKY)

SPECIALIST PLANNING REPORT FOR ENVIRONMENTAL AUTHORISATION PURPOSES



CLIENT: WENTZEL CHRISTOFFEL COETZER & WESSEL PHILIPPUS WESSELS

PREPARED BY: MARIKE VREKEN URBAN AND ENVIRONMENTAL PLANNERS





CONTENTS

(I) TABLE OF CONTENTS

SECTION	A :	BACK	(GROUND 1
	1.	Pur	POSE OF THE REPORT
	2.	Pro	PERTY DESCRIPTION, SIZE AND OWNERSHIP
SECTION	В:	DEVE	LOPMENT PROPOSAL
	3.	DES	CRIPTION OF THE PROPOSED DEVELOPMENT
		3.1.	Accommodation Units – Preferred alternative
		3.2.	Visual Impact & Views
		3.3.	Access & Parking
		3.4.	Accommodation Units – Alternative 111
	4.	PRE	-APPLICATION MEETING GEORGE MUNICIPALITY11
	5.	Pro	POSED LAND DEVELOPMENT APPLICATIONS
SECTION	C :	CON	TEXTUAL INFORMANTS 14
	6.	Loc	ALITY14
	7.	Cur	RENT LAND USE AND ZONING14
		7.1.	Land Use14
		7.2.	Zoning15
	8.	SITE	CHARACTERISTICS15
	;	8.1.	Topography15
	9.	Сна	RACTER OF THE AREA15
SECTION	D:	SPAT	TAL PLANNING POLICIES 17
	10.	Exis	STING POLICY FRAMEWORKS 17
		10.1.	Western Cape Provincial SDF (2014) 17
		10.2.	Western Cape Rural Development Guidelines (2019) 21
		10.3.	Eden Spatial Development Framework (2017) 24
		10.4.	George Spatial Development Framework (2019) 26
		10.5. Framew	Wilderness Lakes Hoekwil Local Spatial Development
		10.6.	George Integrated Development Plan (2017-2022) 29
SECTION	E:	STAT	UTORY REQUIREMENTS30
3_3. _3.	11.		NATIONAL ENVIRONMENTAL MANAGEMENT ACT, 1998 (107 of 1998) 30



	11.1.	Need30
	11.2.	Desirability32
11.3.		Planning Evaluation 33
	2. Sp 013) 34	PATIAL PLANNING AND LAND USE MANAGEMENT ACT, 2013 (ACT 16 OF
13	3. W	ESTERN CAPE LAND USE PLANNING ACT, 2014 (ACT 3 of 2014) 34
	13.1.	Spatial Justice35
	13.2.	Spatial Sustainability 36
	13.3.	Spatial Efficiency37
	13.4.	Spatial Resilience38
	13.5.	Good Administration 38
14	4. Co	ONCLUSION39
(II)	ANNE	XURES
ANNEXU	RE A.	Wilderness Local Council Rezoning & Subdivision approval dated 25
		August 1994
ANNEXU	RE B.	Pre-application Form & Meeting Minutes - George Municipality dated 24
		May 2021
ANNEXU	RE C.	Copy of Title Deed Wilderness Erf 2003 – T22528/2020
ANNEXU	RE D.	SG Diagram No 7730/1995 - Erf 2003
ANNEXU	RE E.	SG Diagram No 7729/1995 – Erf 2002
ANNEXU	RE F.	Servitude Diagram SG 7410-1987 (Servitude over Hoekwil Erf 317)
ANNEXU	RE G.	Architectural 3D representation of proposal – 'Olivier Architects'
ANNEXU	RE H.	Architectural Visual Impact – 'Olivier Architects'
ANNEXU	RE I.	Topo-Cadastral Survey Plan – 'Africa Survey' dated 16 January 2021
(III)	PLANS	5
PLAN 1.	Locality	y Plan
PLAN 2.	Site De	evelopment Plan – Preferred Alternative
PLAN 3. Site Development Plan –Alternative 1		
PLAN 4.	Land U	Jse Plan
(IV)	TABLE	OF FIGURES
FIGURE	1. Prop	oosed SDP3
FIGURE	2. Arch	nitectural 3D representation4



FIGURE 3.	Scaffolding Placed on Site	5
FIGURE 4.	Ocean Views From Scaffolding at ±4m High	6
FIGURE 5.	Architectural 3D representation of actual visual impact	7
FIGURE 6.	Visual Impact as viewed from Wilderness Beach	8
FIGURE 7.	Existing Servitudes - SG Diagram Extracts	8
FIGURE 8.	Current Access to Wilderness Erf Erf 2003	9
FIGURE 9.	Parking Area #1 - SDP Extract	9
FIGURE 10	Parking Area #2 - SDP Extract	. 10
FIGURE 11	Locality	. 14
FIGURE 12	Land Use – Wilderness Erf 2003	. 15
FIGURE 13	Surrounding land uses	. 16
FIGURE 14	Key Transitions for the PSDF	. 18
FIGURE 15	Policies applicable to the proposed development	. 19
FIGURE 16	WCG Rural Land Use Categories	. 22
FIGURE 17	Wilderness and Kleinkrantz Urban Edge	. 26
FIGURE 18.	- Extract Wilderness Lakes SDE	28



SECTION A:

BACKGROUND

1. PURPOSE OF THE REPORT

This report serves as the Specialist "Planning" inputs into the Environmental Authorisation application on Wilderness Erf 2003. The objective of this Specialist Planning Report is to provide a description of the proposed development and to "contextualize" the envisaged project within the administrative, legal and policy planning framework. These policies are not prescriptive legal requirements, but rather guidelines to inform detailed planning and design, and to be interpreted and applied at the level of an individual project.

Wilderness Erf 2003 is currently zoned "Open Space Zone III (OSZIII)" in terms of the George Integrated Zoning Scheme by Law, 2017 and is 2,8135 Ha in extent. The property is currently vacant. Access to the application area is obtained via an access servitude road that runs over Wilderness Erf 2002.

On 25 August 1994, the Wilderness Local Council approved an application for rezoning to subdivisional area for the subdivision of Wilderness Erf 1 into 3x portions (Erf 2002, 2003 & 2004) and a remainder with conditions of approval, that restricted each new property to one dwelling unit. A copy of the letter of approval of this subdivision is attached as **ANNEXURE A**.

The proposal now, is to the construction of 1x main dwelling house and to allow for 4x self-catering guest cottages, a designated parking area along the eastern boundary that makes provision for 4x vehicles, a designated parking area in the north western section of the property that also makes provision for 4x vehicles and from the parking areas and the main dwelling house there will be wooden decking walkways 1.5m above the forest floor towards the cottages. The remainder of the property will be preserved in its natural state.

The proposal was discussed with George Municipality at their pre-applications meeting of 02 June 2021. The minutes for this meeting as well as the completed pre-application form is attached as **ANNEXURE B**.

Eco Route Environmental Consultancy has been appointed to apply for Environmental Authorisation and Marike Vreken Urban and Environmental Planners have been appointed by **WENTZEL CHRISTOFFEL COETZER & WESSEL PHILIPPUS WESSELS** to apply for the required land use rights from George Municipality.

AUGUST 2022 PAGE 1 OF 40



2. PROPERTY DESCRIPTION, SIZE AND OWNERSHIP

A copy of the Title Deed (TT22528/2020) which includes all the information outlined below is contained in **ANNEXURE C**. The SG Diagram (SG 7730/1995 - Erf 2003) for the application area is contained in **ANNEXURE D**. The SG Diagram (SG 7729/1995 – Erf 2002) and Servitude Diagram (SG 7410-1987 - Servitude over Hoekwil Erf 317) indicating the right of way servitudes from which the application area obtains access is contained in **ANNEXURE E** & **ANNEXURE F** respectively.

TITLE DEED DESCRIPTION: Erf 2003, Wilderness, in the Municipality and Division of George,

Province of the Western Cape

TITLE DEED NUMBER: T22528/2020

PROPERTY SIZE: 2,8135 (Two Comma Eight One Three Five) Hectares

REGISTERED OWNER(S): 1. Wentzel Christoffel Coetzer

2. Wessel Philippus Wessels

TITLE DEED RESTRICTIONS: The Title Deed contains no restrictive title deed conditions that

prevent the proposed development.

SERVITUDES: There are no servitudes registered over this property.

Entitled to right of way access over Hoekwill Erf 317 (12m wide)

Entitled to right of way access over Wilderness Erf 2002

BONDS: There is no bond registered over the property.

AUGUST 2022 PAGE 2 OF 40



SECTION B:

DEVELOPMENT PROPOSAL

3. DESCRIPTION OF THE PROPOSED DEVELOPMENT

(Refer to ANNEXURE G: Architectural 3D representation of proposal – 'Olivier Architects'

The proposal entails the construction of 1x main dwelling house and to allow for 4x self-catering 2-storey tree-top cabins with a package plant sewer system **OR** the alternative option that allows for 5x cabins with a septic tank sewer system. The remainder of the property will be preserved, remain untouched forest and continue to be utilised for conservation purposes.

3.1. Accommodation Units – Preferred alternative

(Refer to Plan 2: Site Development Plan – Preferred Alternative)

The main dwelling will be accessed from the current servitude road in the north western corner of the property as indicated on the Site Development Plan (Gate #1). The sizes of the units will be as follows, and shown in the figure below:

- New Main House $(200m^2 + 175m^2 \text{ deck} + 30m^2 \text{ pool}) = 405m^2 \text{ total}$
- 4x cottages of 98m² and each with a 42m² deck = 560m² total
- Parking area = 285m² total

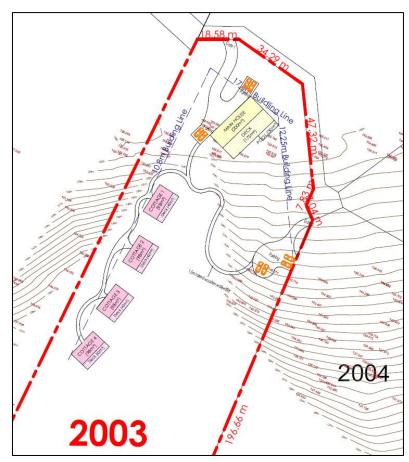


FIGURE 1: PROPOSED SDP

AUGUST 2022 PAGE 3 OF 40



There will be a designated parking area along the eastern boundary of the property that will also be accessed from the current servitude road in the north eastern corner of the property (Gate#2) and makes provision for 4x parking bays. An additional 4x parking bays can be accommodated on-site adjacent to the main dwelling house (accessed from Gate#1). From the parking areas and the main dwelling house, there will be wooden decking walkways 1.5m above the forest floor meandering through the trees to the cottages. Please note that this is a raised boardwalk on the stilts.

The ground floor of the proposed cottages will consist of 2x ensuite bedrooms and a small bath deck. The first floor will consist of a lounge, bathroom, open deck, hammock net, kitchenette and a dining room.



FIGURE 2: ARCHITECTURAL 3D REPRESENTATION

The 4x cottages will be of steel, glass, wood and be constructed on stilts about 4-5m above ground levels to be very light on the environment and have views of the ocean. The style of the cottages and main house will modern but light to fit in with the natural environment. The maximum height for the proposed dwelling will be $\pm 8m$ above NGL or as determined by the Municipality.

The proposal also entails fencing the property along the western boundary with clear-vue fencing for safety for tourists and the owners. No physical boundaries will be erected along the property boundaries as per requirements from George Municipality restricting the movement of natural fauna.

AUGUST 2022 PAGE 4 OF 40



3.2. Visual Impact & Views

(Refer to ANNEXURE H: Architectural Visual Impact - 'Olivier Architects'

In this area and strip where the planned cottages are proposed the trees are much smaller because of the slope, the backdrop will have bush trees so the cottages will be enclosed by trees, but the front views will be open. Scaffolding was placed on the potential locations of the cottages at about 4m high.



FIGURE 3: SCAFFOLDING PLACED ON SITE

AUGUST 2022 PAGE 5 OF 40





FIGURE 4: OCEAN VIEWS FROM SCAFFOLDING AT ±4M HIGH

The visual impact will be insignificant. The proposed development area is relatively well hidden. The proposed house and cottages will not be seen from the "Map of Africa" road nor from the main road coming from Knysna which is blocked by a hill in front of that section.

AUGUST 2022 PAGE 6 OF 40





FIGURE 5: ARCHITECTURAL 3D REPRESENTATION OF ACTUAL VISUAL IMPACT

Due to the small scale of the top section of the units and the fact that it is surrounded by forest, it will be very difficult to see these units. The section proposed for the development will be behind a small hill that makes it impossible to see from the road. The only area the proposed units and main dwelling will be spotted is from a section on Wilderness beach as indicated below.

AUGUST 2022 PAGE 7 OF 40





FIGURE 6: VISUAL IMPACT AS VIEWED FROM WILDERNESS BEACH

3.3. Access & Parking

Access to Erf 2003 is obtained from the existing access servitude that runs over Hoekwil Erf 317 & the existing access servitude road that runs over Wilderness Erf 2002 as indicated on the SG diagram extracts below.

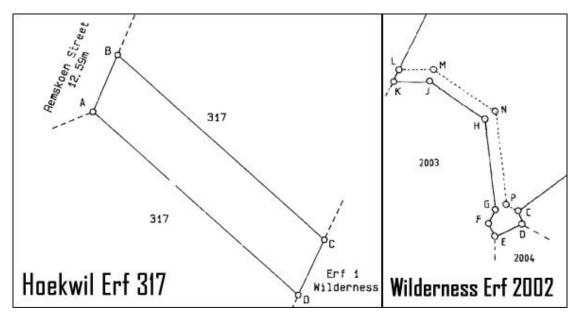


FIGURE 7: EXISTING SERVITUDES - SG DIAGRAM EXTRACTS

These access servitudes are accessed directly off the public road 'Remskoen Street' that runs along the northern boundary of Hoekwil Erf 317. This road is also the access road to the 'The Map of Africa' lookout point.

AUGUST 2022 PAGE 8 OF 40





FIGURE 8: CURRENT ACCESS TO WILDERNESS ERF ERF 2003

The main dwelling house will be accessed from the current servitude road in the north northern corner of the property Plan (Gate #1). 4x parking bays can be accommodated on-site adjacent to the main dwelling house as indicated in the figure below.

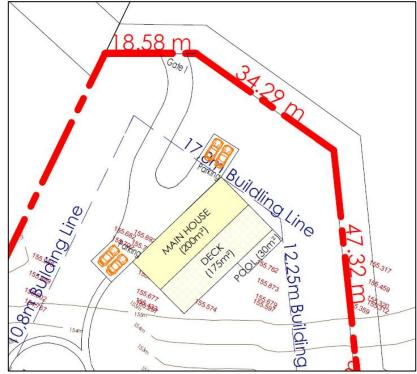


FIGURE 9: PARKING AREA #1 - SDP EXTRACT

AUGUST 2022 PAGE 9 OF 40



There will be a designated parking area along the eastern boundary of the property that will also be accessed from the current servitude road in the north eastern corner of the property (Gate#2) and makes provision for 4x parking bays.

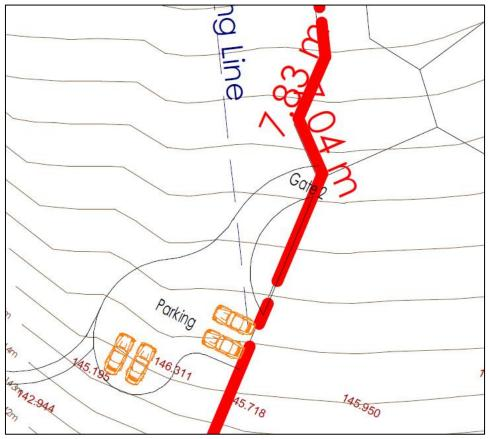


FIGURE 10: PARKING AREA #2 - SDP EXTRACT

From the parking areas and the main dwelling house, there will be wooden decking walkways 1.5m above the forest floor meandering through the trees to the cottages, hence no roads will be developed on the property.

The George Integrated Zoning Scheme by Law, 2017 does not have a prescribed number of parking bays for this specific zone or proposed land use ('tourist accommodation').

The proposal makes provision for 1x parking bay per treetop cabin (4x parking bays in the designated parking area – accessed from Gate#2) as well as 4x parking bays in the main dwelling house parking area (accessed from Gate#1).

3.4. Sewer Reticulation

Currently there is no sewer reticulation in close proximity to the site. In light of this it is proposed that a package plant is installed to accommodate the sewerage generated on site. The BEPAC 5C is a system installed partially above ground, while the Kingspan Klargester Biodisc is installed below ground.

AUGUST 2022 PAGE 10 OF 40



3.5. Accommodation Units - Alternative 1

(Refer to Plan 3: Site Development Plan -Alternative 1)

This alternative entails the construction of 1x main dwelling house and to allow for 5x self-catering 2-storey tree-top cabins.

The main dwelling will be accessed from the current servitude road in the north western corner of the property as indicated on the Site Development Plan (Gate #1). can be accommodated on-site adjacent to the main dwelling house. The sizes of the units will be as follows, and shown in the figure below:

- New Main House $(200m^2 + 175m^2 \text{ deck} + 30m^2 \text{ pool}) = 405m^2 \text{ total}$
- 5x cottages of 98m² and each with a 42m² deck = 700m² total
- Parking Area = <u>359m²</u> total

There will be a designated parking area along the eastern boundary of the property that will also be accessed from the current servitude road in the north eastern corner of the property (Gate#2) and makes provision for <u>6x parking bays</u>.

From the parking areas and the main dwelling house, there will be wooden decking walkways 1.5m above the forest floor meandering through the trees to the cottages. The ground floor of the proposed cottages will consist of 2x ensuite bedrooms and a small bath deck. The first floor will consist of a lounge, bathroom, open deck, hammock net, kitchenette, and a dining room. Comparison of the 2 alternatives parameters and disturbance area are indicated in the table below.

Currently there is no sewer reticulation in close proximity to the site. In light of this for this alternative it is proposed that a Septic tank system is be used.

DISTURBANCE	PREFERRED ALTERNATIVE	ALTERNATIVE 1
No of units	4x units + 1x main dwelling	5x units + 1x main dwelling
	house	house
Coverage	3.42%	3.93%
Parking bays	8	10
Total disturbance	1250m²	1464m²

From the table above it is clear that the preferred alternative has a smaller disturbance area and thus this option is preferred. The local municipality is not entirely in favour of this system as the steepness of the driveway might be an obstacle for the honeysucker and therefore would prefer an alternative solution with regards to sewer reticulation.

4. PRE-APPLICATION MEETING GEORGE MUNICIPALITY

The proposal was discussed by the George Municipality Pre-application Panel at their pre-application meeting of 02 June 2021. The following points were made for the applicant to bear in mind when submitting the land use application:

AUGUST 2022 PAGE 11 OF 40



TOWN PLANNING:

- Erf 2003, Wilderness was part of Erf 1 Wilderness, which was subdivided in the early 1990's. The subdivision was only considered with strict development conditions and each portion was restricted to one dwelling house. Therefore, Erf 2003 Wilderness is restricted to one dwelling house.
- The existing subdivision and rezoning was allowed with the intention that the area be mainly for conservation purposes and therefore the restrictive condition that only one dwelling house be allowed on the subdivided portions.
- A geotechnical report was also required to determine if the land is suitable for development of a
 dwelling house, this report dates back to 1995 and must be updated. No rocks may be removed prior to
 the consultation of a geotechnical engineer, because of possible landslides.
- The position of the dwelling house must be in conjunction with the conservation body (Cape Nature).
- The dwelling house should also follow the profile of the property, thus "step" and must be constructed with materials of natural colours.
- No physical boundaries between the properties will be allowed, therefore the proposed fence around the dwelling house should be determined within the environmental report (movement of natural fauna may not be restricted). This will require the amendment of condition of approval.
- An Environmental Management/Conservation plan will be required.
- The building lines and height restrictions should be determined with the main purpose of conservation.
- The old Wilderness Structure plan restricted dwelling houses in a conservation zone to single storey and maximum height of 5m.
- A visual impact assessment will be required.
- The MSDF, Wilderness Lakes and Hoekwil LSDF should be addressed as well as the Rural development quidelines.
- Parking should be in line with the GIZS.
- Detailed development parameters will be determined when more information becomes available with the main purpose of conservation of the environment.
- The history of the property should be addressed and considered with the new proposal.
- An OSCAE (Outeniqua Sensitive Area) Permit will also be required.

CES:

- Access restricted to Remskoen Road via exiting servitude over erf 2002 & 317.
- Water supply need to be verified as the current water supply is limited to a 50 mm uPVC pipe. Any cost with reference to the upgrading, as a result of the development, will be for the cost of the developer.
- Sanitation will have to be handled on site. All procurement required have to be address to the satisfaction department of CES
- SANRAL should be requested for comments as well (02/06/2021)

ETS:

Single point of supply allowed. All cost for the bulk supply point will be for the developer. (2021-06-02)

The minutes for this meeting as well as the pre-application is attached as **ANNEXURE B.**

AUGUST 2022 PAGE 12 OF 40



5. PROPOSED LAND DEVELOPMENT APPLICATIONS

Wilderness Erf 2003 is currently zoned "Open Space Zone III" in terms of the George Integrated Zoning Scheme by Law, 2017.

The primary rights for properties zoned "Open Space Zone III (OSZIII)" is 'nature conservation area' meaning:

- "...the use and management of land with the objective of preserving the natural biophysical characteristics of that land, such as the fauna and flora and includes:
 - <u>a dwelling house</u> on a property zoned solely Open Space Zone III; but does not include tourist facilities, tourist accommodation or agriculture..."

To allow for the proposed tourist accommodation units, an application must be made for a **consent use** to allow for 'tourist accommodation'. The George Integrated Zoning Scheme by Law, 2017 defines a 'tourist accommodation' as:

"...means a harmoniously designed and built holiday development, used for holiday or recreational purposes, whether in private or public ownership, that:

- consists of a single enterprise that provides overnight accommodation by means of short-term rental or time-sharing only.
- may include the provision of a camping site, caravan park, chalets or mobile home park,
- resort shop, private or public roads; and does not include a hotel or wellness centre..."

As per condition <u>2.9 (a)(iii)</u> of the rezoning and subdivision approval issued by the Wilderness Local Council dated 25 August 1994, Wilderness Erf 2003 is restricted to **one dwelling house** only. This restrictive condition must either be amended or deleted in terms of Section 15 (2)(h) of the George Municipality: Land Use Planning By-Law, 2015.

To allow for the proposed development, the following land development applications will be required to obtain the intended development rights:

- (i) Application for a consent use to allow for (4x) 'tourist accommodation units' on Wilderness Erf 2003 in terms of Section 15(2)(o) of George Municipality By-law on Municipal Land Use Planning (2015); and
- (ii) Application for the amendment / deletion of condition 2.9 (a)(iii) of the rezoning and subdivision approval dated 25 August 1994 to allow for (4x) additional dwelling units on Wilderness Erf 2003 in terms of Section 15(2)(h) of the George Municipality By-law on Municipal Land Use Planning (2015).

The proposed main dwelling house will comply with the definition of 'nature conservation area' and therefore no land use application is required.

Conditions shall be laid down by George Municipality with regards to development parameters, density, layout, landscaping and building design, and a layout plan shall be approved by and filed with the local authority, clearly indicating the position of all structures.

AUGUST 2022 PAGE 13 OF 40



SECTION C:

CONTEXTUAL INFORMANTS

6. LOCALITY

(Refer to Plan 1: Locality Plan)

Wilderness Erf 2003 is located in Remskoen Road, Wilderness and approximately 115m from the "Map of Africa Viewpoint". The GPS coordinates for the centre of the property is 33°59'40.34"S & 22°33'43.10"E.



FIGURE 11: LOCALITY

7. CURRENT LAND USE AND ZONING

7.1. Land Use

Wilderness Erf 2003 is currently vacant and currently covered with natural forest. The vegetation variant on-site includes a mix of Southern Afro temperate forest and Goukamamma Dune thicket vegetation.

AUGUST 2022 PAGE 14 OF 40





FIGURE 12: LAND USE - WILDERNESS ERF 2003

7.2. Zoning

Wilderness Erf 2003 is currently zoned "Open Space Zone III (OSZIII)" in terms of the George Integrated Zoning Scheme by Law, 2017.

8. SITE CHARACTERISTICS

8.1. Topography

(Refer to **ANNEXURE 1**: Topo-Cadastral Survey Plan – 'Africa Survey' dated 16 January 2021)

The topography of the application area (northern section) is characterised by moderately sloping typography. The height of the application area drops from approximately 155m above Mean Sea Level (MSL) to approximately 116m above MSL in a south-eastern direction as per the Topo-Cadastral survey done by 'Africa Survey'.

The southern portion of the property has very steep slopes and was not surveyed as this portion is not suitable for development. The average slope percentage for this portion of the land is within the 30%+ category which is NOT suitable for further development.

9. CHARACTER OF THE AREA

(Refer to Plan 4: Land Use Plan)

The surrounding land uses are predominantly rural, with a mixture of tourist facilities, tourist accommodation, rural residential, agricultural, vacant sites. Remskoen road provides access to numerous uses in the area. The most recognizable landmark in the area is the Map of Africa Viewpoint which is located northwest of the application area. The area has retained its mainly rural character despite its diversified land uses.

AUGUST 2022 PAGE 15 OF 40



Other noticeable tourist accommodation establishments in the surrounding area include:

•	Greg Dale Estate	RE/ Erf 319
•	Swallow Farm	Erf 316
•	Serenity	Erf 314
•	Kaaimans River House	Erf 1017
•	Bushmans Kloof Wilderness	RE/Erf 320
	Reserve and Wellness Retreat	

Serenity RE/Erf 314
 Kaaimanskop Erf 381
 The Loft RE/Erf 1744



FIGURE 13: SURROUNDING LAND USES

Given the proposals unique locational requirements and the variety of land uses in the immediate surrounding area, the development is ideal to be situated where it is. With plenty of well-established unique tourist accommodation facilities in the area, it can, therefore, be concluded that the proposed development will be consistent with the surrounding area.

AUGUST 2022 PAGE 16 OF 40



SECTION D:

SPATIAL PLANNING POLICIES

10. EXISTING POLICY FRAMEWORKS

This section will discuss the applicable policy frameworks that influence any development proposal on the application area. These include:

10.1. Western Cape Provincial SDF (2014)

The Western Cape Provincial SDF was approved in 2014 by the Western Cape Parliament and serves as a strategic spatial planning tool that "communicates the provinces spatial planning agenda".

The PSDF sets out a policy framework within which the Western Cape Government will carry out its spatial planning responsibilities. Each of the three spatial themes contributes to the achievement of the Western Capes strategic objectives. These policies are categorised into three themes, namely:

Resources: Sustainable use of spatial assets and resources
 Space Economy: Opening up opportunities in the Space Economy
 Settlement: Developing Integrated and sustainable settlements.

The Western Cape's agenda for spatial transformation and improved efficiencies in the use of natural resources are closely linked. The PSDF states that the paradigm that economic growth implies the ongoing depletion of the Province's natural capital needs to be broken. This is the rationale for the PSDF embracing a transition to a Green Economy. The so-called 'decoupling' of economic growth strived for, requires reductions/substitutions and/or replacements in the use of limited resources, while avoiding negative environmental impacts. The table below contains a summary of the key transitions promoted in the PSDF:

AUGUST 2022 PAGE 17 OF 40



PSDF THEME	FROM	ТО
	Mainly curative interventions	More preventative interventions
RESOURCES	Resource consumptive living	Sustainable living technologies
	Reactive protection of natural, scenic and agricultural resources	Proactive management of resources as social, economic and environmental assets
00 00 00 00 00 00 00 00 00 00 00 00 00	Fragmented planning and management of economic infrastrucutre	Spatially aligned infrastructure planning, prioritisation and investment
SPACE- ECONOMY	Limited economic opportunities	Variety of livelihood and income opportunities
	Unbalanced rural and urban space economies	Balanced urban and rural space economies built around green and information technologies
	Suburban approaches to settlement	Urban approaches to settlement
	Emphasis on 'greenfields' development and low density sprawl	Emphasis on 'brownfields' development
	Low density sprawl	Increased densities in appropriate locations aligned with resources and space-economy
SETTLEMENT	Segregated land use activities	Integration of complementary land uses
	Car dependent neighbourhoods and private mobility focus	Public transport orientation and walkable neighbourhoods
	Poor quality public spaces	High quality public spaces
	Fragmented, isolated and inefficient community facilities	Integrated, clustered and well located community facilities
	Focus on private property rights and developer led growth	Balancing private and public property rights and increased public direction on growth
	Exclusionary land markets and top-down delivery	Inclusionary land markets and partnerships with beneficiaries in delivery
	Limited tenure options and standardised housing types	Diverse tenure options and wider range of housing typologies
	Delivering finished houses through large contracts and public finance and with standard levels of service	Progressive housing improvements and incremental development through public, private and community finance with differentiated levels of service

FIGURE 14: KEY TRANSITIONS FOR THE PSDF

The recent shift in legislative and policy frameworks have clearly outlined the roles and responsibility of provincial and municipal spatial planning and should be integrated towards the overall spatial structuring plan for the province to create and preserve the resources of the province more effectively through sustainable urban environments for future generations. This shift in spatial planning meant that provincial inputs are in general limited to provincial scale planning.

The proposed development complements the SDF's spatial goals that aim to take the Western Cape on a path towards:

- (i) Greater productivity, competitiveness and opportunities within the spatial economy;
- (ii) More inclusive development and strengthening the economy in rural areas; and
- (iii) Strengthening resilience and sustainable development.

AUGUST 2022 PAGE 18 OF 40



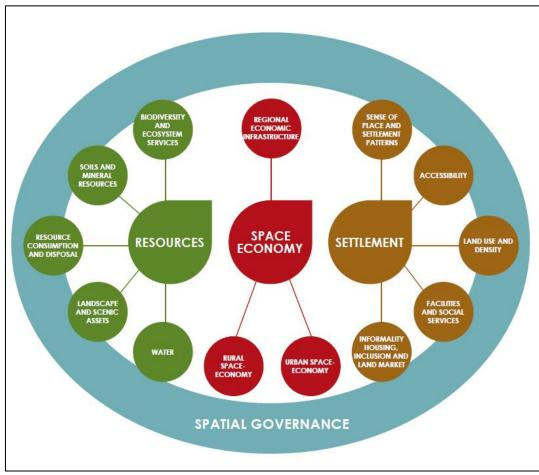


FIGURE 15: POLICIES APPLICABLE TO THE PROPOSED DEVELOPMENT

However, it is important to note some of the key policies laid down by the PSDF have a bearing on the proposed development.

POLICY R1: PROTECT BIODIVERSITY AND ECOSYSTEM SERVICES

POLICY STATEMENT	DEVELOPMENT'S RESPONSE
1. Continue to use CBA mapping to inform spatial planning and land use management decisions in the Province.	 The entire property is a Critical Biodiversity Area as identified according to a desktop study.
	■ A Biodiversity Specialist (Fynbos Specialist), was appointed to conduct a Biodiversity Assessment on Wilderness Erf 2003 for the proposal. These investigations will also help determine the ideal location for the proposed units, the main dwelling and should be addressed in the EIA.
	The objective of this is to "Maintain in a natural or near-natural state, with minimal loss of natural habitat. Degraded areas should be rehabilitated.

AUGUST 2022 PAGE 19 OF 40



POLICY R5: SAFEGUARD CULTURAL AND SCENIC ASSETS

POLICY STATEMENT	DEVELOPMENT'S RESPONSE
5. Priority focus areas proposed for conservation or protection include: a. Rural landscapes of scenic and cultural significance situated on major urban edges and under increasing development pressure, e.g. Cape Winelands b. Undeveloped coastal landscapes under major development pressure c. Landscapes under pressure for large scale infrastructural developments such as wind farms, solar energy facilities, transmission lines and fracking, e.g. Central Karoo d. Vulnerable historic mountain passes and 'poorts'	 We are a "rural landscape of scenic and cultural significance" – The proposal will comprise the preservation of indigenous vegetation and upkeep of the property ie. alien clearing. Also, the preservation of the natural forest and the design is to incorporate with the natural area. The proposed units will be on stilts to have minimal disturbance footprints. The same for the proposed walkways

POLICY S1: PROTECT, MANAGE AND ENHANCE SENSE OF PLACE, CULTURAL AND SCENIC LANDSCAPES

POLICY STATEMENT	DEVELOPMENT'S RESPONSE
5. Conservation strategies, detailed place- specific guidelines and explicit development parameters must supplement urban edges to ensure the effective management of settlement and landscape quality and form.	 The proposed development is in line with this policy statement. The property is in line with its demarcation being utilised for conservation purposes outside the urban edge ensuring the effective management of settlement and landscape quality and form.

Planning Implication:

The application area is outside the demarcated urban edge, but the proposal is in line with the current land use rights considered conservation purposes and allows for a consent use for tourist accommodation as being applied for. The WCSDF does not set out specific guidelines for implementation but a supporting document (Western Cape Rural Development Guidelines, 2019) that is a guide to follow when implanting specific types of developments described in the paragraph below. According to this document the proposal falls within the category of conservation and rural accommodation.

The proposal is in line with the provisions of this spatial document and is consistent with the strategic objectives and policies as set out by the Western Cape Spatial Development Framework.

AUGUST 2022 PAGE 20 OF 40



10.2. Western Cape Rural Development Guidelines (2019)

The Western Cape Land Use Planning: Rural Areas Guideline as approved by Provincial Minister on 3 March 2019 and forms part of the roll-out of the PSDF; the objectives of Rural Areas Guideline are to:

- To promote sustainable development in appropriate rural locations throughout the Western Cape and ensure that the poor share in the growth of the rural economy.
- Safeguard priority biodiversity areas and the functionality of the Province's life-supporting ecological infrastructure and ecosystem services (i.e. environmental goods and services).
- To maintain the integrity, authenticity, and accessibility of the Western Cape's significant farming, ecological, cultural and scenic rural landscapes, and natural resources.
- To assist Western Cape municipalities to **plan and manage** their rural areas more effectively and to inform the principles of their zoning schemes and spatial development frameworks in a pro-active manner.
- Provide clarity to all role players and partners (public and private) on the type of development that is appropriate **beyond the current built-up areas**, suitable locations where it could take place, and the **desirable form and** scale of such development.
- Be viewed as a gender mainstreaming tool that will move the Western Cape further along the trajectory towards the achievement of equality, particularly the youth and gender equality imperatives in rural land use planning.

GUIDELINES FOR RESPECTIVE LAND USES

Development in a rural area should not:

- have a significant negative impact on biodiversity, ecological system services or the coastal environment;
- lead to the loss or alienation of agricultural land or has a cumulative impact thereupon;
- compromise existing or potential farming activities;
- compromise the current and future possible use of mineral resources;
- be inconsistent with the cultural and scenic landscape within which it is situated;
- lead to inefficient service delivery or unjustifiable extensions to the municipality's reticulation networks;
- impose real costs or risks to the municipality delivering on their mandate; and
- infringe on the authenticity of the rural landscape.

AUGUST 2022 PAGE 21 OF 40



The Western Cape Government approach to managing development pressures for the rural land uses is placed under the following categories:



FIGURE 16: WCG RURAL LAND USE CATEGORIES

The proposed land uses would be categorised as:

- RURAL ACCOMMODATION
- CONSERVATION

These categories are summarised as follow:

Rural Accommodation: Given the Western Cape's unique rural communities and landscapes, tourism offers exciting prospects to diversify and strengthen the rural economy. Accordingly, the WCG approach to Rural Accommodation is to facilitate the provision of a variety of short-term tourism accommodation across the rural landscape, that is in keeping with the local character.

Towards integrated rural development and sustainable settlements in the Western Cape, new housing development beyond the current extent of urban development needs to be curtailed. The WCG approach to Rural Accommodation is to channel pressures for residential development to existing towns, villages and hamlets. On-the-farm accommodation for Agri workers should be provided in a sustainable manner that does not compromise the functionality and integrity of farming practices.

The WCG approach is to prevent further development of extensive residential lifestyle properties (i.e. smallholdings) in the rural landscape. New smallholdings can be established on suitable land on the urban fringe.

Accommodation in the rural areas cater for:

- Tourist Accommodation, including resorts and nature reserves; and
- Agri worker housing.

AUGUST 2022 PAGE 22 OF 40



Other than the abovementioned opportunities and types of accommodation, no other residential development or accommodation units are allowed in the rural landscape. The following accommodation types should be avoided at all costs:

- Multiple residences of owners of farms, nature reserves or resorts where the owner is an entity with more than one shareholder.
- Alienable units.
- Urban sprawl into the rural landscape, including linear coastal development.
- New settlements.

This policy envisages a wide range of accommodation/residential opportunities in the rural area which is summarised in the table below:

LOCATION	TYPE OF ACCOMMODATION
Farms	One homestead (owner's dwelling)
	Five additional dwellings
	Agri worker housing
	Guesthouse
	Camping sites
Resorts	Temporary Tourist accommodation
	Employees' accommodation
Nature reserves	One homestead (Owner's dwelling)
	Accommodation for tourists
	Employees' accommodation
Smallholdings	One homestead (Owner's dwelling)
(on the urban fringe)	Second dwelling
	Guesthouse
Agri-village	Accommodation for bona fide Agri workers

Conservation: Biodiversity, heritage and scenic resources all form part of the rural conservation agenda, both at the landscape and farm level. The WCG approach to Conservation is to formally protect priority conservation areas, establish ecological linkages across the rural landscape, and mainstream a conservation ethic into all rural activities.

The objectives for this category as per the guidelines are:

- Protect and conserve important terrestrial, aquatic (rivers, wetlands and estuaries) and marine habitats, as identified through a Systematic Biodiversity Planning or similar conservation planning process.
- Facilitate the formal protection of priority conservation areas (public and private), as well as implementing conservation management actions for CBAs and ESAs that are not formally proclaimed nature reserves.
- Towards mitigating against the impacts of climate change, to establish ecological corridors across the rural landscape.
- Protect the scenic qualities of the Western Cape's cultural and natural landscapes.

AUGUST 2022 PAGE 23 OF 40



 Protect the Western Cape's rural 'sense of place' and structures of heritage and archaeological significance, and ensure that new development respects cultural landscapes and sites.

Planning Implication:

The Rural Development Guidelines are guidelines to maintain the unique character of rural areas and to guide spatial planning and land use management in rural areas. define "rural" areas as "all areas outside of the physical outer edge of existing built-up areas and settlements, no matter how small", which would classify the property as being rural in nature. The intended land use on the application area **is in line** with the objectives (as outlined above). The guidelines encourage 'tourist accommodation', including resorts and nature reserves and preservation and conservation of the remainder of the property. It must be noted that these are merely guidelines for implementation.

10.3. Eden Spatial Development Framework (2017)

The Eden District Spatial Development Framework was approved in 2017 and aims to establish a strong strategic direction and vision, towards increasing levels of detail in the spatial recommendations that are directive rather than prescriptive and guiding local municipalities in the District regarding future spatial planning, strategic decision-making and regional integration.

This vision and strategic direction identify the four key drivers of spatial change within the District. These drivers are defined in terms of spatial legacies, current challenges, future risks and prospects. The four drivers of change around which this SDF are framed are"

- **Strategy 1:** The economy is the environment; a strategy founded on the principle that a sustainable economy in Eden District is an economy that is positioned for growth.
- Strategy 2: Regional accessibility for inclusive growth; a strategy that is based on the notion that improved regional accessibility is essential to achieving inclusive growth
- Strategy 3: Coordinated growth management for financial sustainability; a strategy informed by the realities of global fiscal austerity and the need for responsible growth management that does more with less to secure future social and economic resilience.
- **Strategy 4:** Planning, budgeting and managing as one government, this strategy highlights that real intergovernmental cooperation is essential to achieving the spatial transformation goals of SPLUMA and the three spatial strategies above.

AUGUST 2022 PAGE 24 OF 40



These strategies lie at the heart of this SDF and the problem statement, spatial concept, spatial proposals and implementation are organised around these directives.

The following Spatial Policy Statements & Guidelines apply to the proposed land development planning application:

STRATEGY: GROWTH MANAGEMENT		
Policy 3.2. Contain settlement sprawl		
Guideline 3.2.6. Manage development in rural and agricultural landscapes	COMPLIANCE WITH THE LAND DEVELOPMENT APPLICATION	
New investment in rural areas should not:		
 Have a significant impact on biodiversity; Alienate unique or high-value agricultural land; Compromise existing farming activities; Compromise the current and future use of mineral resources; Be inconsistent with cultural and scenic landscapes within which it is situated; Involve extensions to the municipality's reticulation networks; Impose real costs or risks to the municipality delivering on their mandate; and Infringe on the authenticity of the rural landscape and heritage assets. 	 With no significant impact on biodiversity, the proposed accommodation units will be on stilts to have minimal disturbance. The remainder of the property will be preserved, remain untouched forest and continue to be utilised for conservation purposes. Wooden decking walkways 1.5m above the forest floor meandering through the trees to the cottages. No physical boundaries will be erected restricting the movement of natural fauna. The scenic landscape will be protected and fully utilised maximising the potential of scenic views. 	

According to the Eden SDF, Wilderness is categorised as a "**Specialised Coastal Centre**" and the function or role of Wilderness within the Eden District is a 'Tourism and residential node in the forest'.

Planning Implication:

The Spatial document emphasises sustainable development and protecting the environment which is the economy of the unique Eden area. The proposal as outlined is in line with the Eden SDF's function, role and vision for the town. The proposal will promote the tourism sector and the local economy whilst also providing a sought-after form of accommodation and unique conservation services and strategies.

The proposal has no direct link with all the strategies and the guidelines of the Eden SDF but is consistent with the overall vision of this spatial document. The proposal is however directly in line with Guideline 3.2.6. that focuses on managing the development in rural and agricultural landscapes. The proposal is in line with the provisions.

AUGUST 2022 PAGE 25 OF 40

^{1 &}quot;Urban centres with a special function (often tourism related), as well as a role in terms of servicing the surrounding areas and containing a mix of economic activities and services.



10.4. George Spatial Development Framework (2019)

The George SDF was adopted by George Municipality in 2019. This MSDF is a review of the SDF for the George Municipality adopted in 2013, drafted under the Built Environment Support Programme and re-adopted on 31 May 2017 concurrently with the new generation IDP (2017 - 2022).

The George SDF is informed by the strategic direction taken by a Municipality's Integrated Development Plan. The George SDF articulates a clear spatial vision for a municipality's urban and rural areas and specifies objectives and strategies to be implemented to realise this vision.



FIGURE 17: WILDERNESS AND KLEINKRANTZ URBAN EDGE

The application area is located outside the urban edge of the George Municipal Area. The following policy guideline(s) applies to the application area.

POLICY D6: MINIMISE THE IMPACT OF DEVELOPMENTS ON VISUAL LANDSCAPES AND CORRIDORS

The George Municipality's Landscape Characterisation Visual Resource Management Analysis (2009) determines visually sensitive areas in the George landscape and must be applied to manage visual impacts of development.

POLICY GUIDELINE

b) The southern slopes of the hills north of the Wilderness Lakes areas, as viewed from the current N2, should be safeguarded against development to maintain the green backdrop and 'wilderness' trademark. Only dwelling houses with restricted outbuildings should be allowed in sensitively placed areas on individual properties. Guesthouses that are run from existing dwellings can also be considered.

AUGUST 2022 PAGE 26 OF 40



The SDF further outlines that at the municipal scale, the key challenge is to manage the development and growth of the urban settlements to ensure ongoing sustainability and affordability whilst providing for the needs of the communities. Maintaining a balance between the need to deliver services and develop and grow the economy, within both the urban and the rural context, is critical.

The current settlement pattern in the municipal area is dominated by the George city area as the primary regional service centre. How the functionality of rural areas and accordingly, the wellbeing of the rural population, is supported will have a direct impact on the pressure felt by the urban areas to house people and to provide services. This MSDF aims to balance its attention between the urban and rural. At the same time, the clear concentration of most of the municipality's population in the George city area justifies a focus on this area, within the context of the municipal area as a whole

The MSDF's implementation is supported by a series of Local Spatial Development Frameworks currently in place. The Wilderness, Lakes and Hoekwil LSDF, 2015 structure plan applies to the application area and compliance therefore described in the paragraph below.

Planning Implication:

The Spatial Development Framework for the George Municipal area set our broad guidelines and policies to manage urbanisation and any future developments. To summarise the findings the Spatial Development Framework, highlight the importance to balance the attention between the urban and rural areas, to protect the rural areas from unwanted development and urbanisation into the rural areas that would impact the character of the area. The detailed structure plans specify proposals and demarcations for each area, and the applicable local SDF for the application area is the Wilderness Lakes Hoekwil Local Spatial Development Framework, 2015 as described below.

10.5. Wilderness Lakes Hoekwil Local Spatial Development Framework, 2015

Wilderness and The Lakes area, including Hoekwil and the agricultural areas to the north, have a specific and unique character that defines the area, attracts vast numbers of tourists to our area and contains very sensitive and valuable landscapes. To assist decision-makers and developers to manage the future development of this area, the George Town Council approved guidelines to ensure the sustainable use and protection of the positive landscape characteristics of this area.

AUGUST 2022 PAGE 27 OF 40



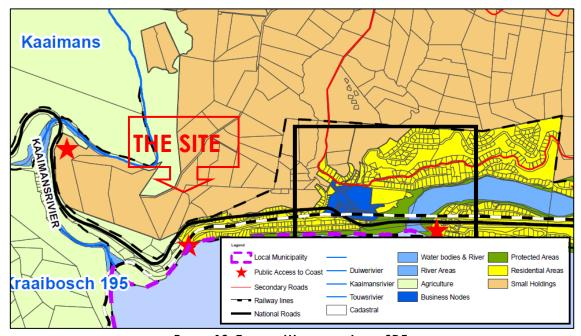


FIGURE 18: EXTRACT WILDERNESS LAKES SDF

According to the Wilderness Lakes Hoekwil Local Spatial Development Framework, 2015 the subject property is earmarked for "**Small Holdings**":

- Smallholdings: The main goal of the local spatial development framework as far as existing smallholding precincts are concerned is to ensure that the character and ambience of these areas are protected and to ensure that the overall landscape character of the study area is retained and improved through appropriate measures.
- Secondly, the approach is to prevent further development of smallholdings or extensive residential lifestyle properties in the rural landscape.
- No further extensions to the demarcated smallholding areas should be considered.
- This SDF states that the following uses are considered desirable for smallholdings subject to the overarching principles contained in section 4.2: riding school, plant nursery, commercial kennel, intensive animal farming, and intensive horticulture, subject to these activities not causing excessive water usage, undue noise, light pollution, effluent generation or odours. In addition to the primary rights, the *smallholding area should also cater for certain tourist facilities such as second dwelling units, guest houses, bed and breakfast establishments*, tourist facilities, also subject to these activities not causing excessive water usage, undue noise, light pollution, effluent generation or odours.

Planning Implication:

The Wilderness Lakes SDF has a strong emphasis that is to ensure that the character and ambience of these areas are protected and to prevent further development of smallholdings. However, the SDF states that in addition to the primary rights smallholdings in the area should cater for certain tourist facilities that are not harmful to the environment or the character of the area. The proposal will have minimal impact on the

AUGUST 2022 PAGE 28 OF 40



environment, service requirements and will aim to preserve the character of the area. The guidelines for implementation allowing for the proposed development will have to be strictly adhered to, to ensure compliance therewith whilst being in line with the character of the surrounding area.

10.6. George Integrated Development Plan (2017-2022)

George Municipality's IDP covers the five-year period 2017 - 2022 and it represents the fourth generation of cyclical strategic planning in the local sphere of government.

The IDP is a municipal planning instrument that drives the process to address the socioeconomic challenges as well as the service delivery and infrastructure backlogs experienced by communities in the municipality's area of jurisdiction.

The George IDP identified five strategic objectives for the Municipal Area. These agreed-upon strategic objectives are:

- SO1 Develop & Grow George;
- SO2 Safe, Clean and Green;
- SO3 Affordable quality services;
- SO4 Participative Partnerships; and
- SO5 Good Governance and Human Capital.

The application area is located within **Ward 4** of the George Municipality consisting of the following areas: Hoekwil, Kleinkrantz, Kleinkrantz Farms, Pine Dew, Touwsranten, Wilderness, Wilderness Heights, The Dunes, Drie Valleyen.

None of the identified ward-based needs and challenges has a direct bearing or any reference to the proposed development on the subject property

Planning Implication:

The IDP is a municipal planning tool to integrate municipal planning and allocate municipal funding to achieve strategic objectives that will contribute to the overall municipal vision. The proposal will provide new and additional economic growth prospects.

This project will start with investment into local construction companies and their workforce. All local suppliers involved. Permanent employment of staff to manage the day-to-day operations of the guest cottages. The proposal will also secure long-term investment of tourists to the area as well as temporary and permanent employment opportunities for the ward. The socio-economic impacts of the proposed development will also contribute to the municipal revenue base. The proposal can be considered to be in line with the IDP enabling an economic environment through local economic development initiatives.

AUGUST 2022 PAGE 29 OF 40



SECTION E:

STATUTORY REQUIREMENTS

11. THE NATIONAL ENVIRONMENTAL MANAGEMENT ACT, 1998 (107 OF 1998)

The National Environmental Management Act (NEMA) requires that all aspects of potential impacts of a proposed development are assessed within an Environmental Impact Assessment (EIA), with many specialists involved to investigate these potential impacts. From a Town Planning perspective, one of the most important considerations when providing input into the wider EIA process is the Need and Desirability' of a potential project.

The Guideline on Need and Desirability published by the Department of Environmental Affairs and Development Planning (DEADP) goes to great lengths to explain that the 'Need' for a project relates to its 'timing', where the 'Desirability' related to the 'placing' of the proposed development; i.e. is this the right time and is it the right place for locating the type of land-use/activity being proposed.

11.1. Need

Need, as defined by DEADP refers to the timing of the proposal, as such the question 'do we need this development now?'. In answering this question, the planning and land use policy of the area must be examined. Therefore, the consistency with the existing approved Spatial Development Framework (SDF), the current Integrated Development Plan (IDP) and other municipal planning policies are important in the consideration of need.

Further considerations of need include the need of the community/area of the activity & land use – is the development "a societal priority". The need for a project also relates to the services capacity and consistency with infrastructure planning.

According to the current George SDF, the application area is outside the demarcated urban edge and highlights the importance to balance the attention between the urban and rural areas, to protect the rural areas from unwanted development and urbanisation into the rural areas that would impact the character of the area. The Western Cape SDF requires compliance with the guidelines namely Rural Development Guidelines that categories areas and appropriate land uses within these areas and guidelines for implementation. The intended land use on the application area is in line with the objectives for the categories allowed or recommended within 'natures reserves' being, *one homestead (Owner's dwelling) and accommodation for tourists*. These guidelines encourage 'tourist accommodation', including resorts and nature reserves and preservation and conservation of the remainder of the property. The Eden SDF emphasises sustainable development and protecting the environment which is the economy of the unique Eden area. The GSDF highlights the importance to balance the attention between the urban and rural areas, to protect the rural areas from unwanted development and urbanisation into the rural areas that would impact the character of the area. The local structure plan

AUGUST 2022 PAGE 30 OF 40



earmarks the application area as a 'smallholding' and has a strong emphasis to ensure that the character and ambience of these areas are protected and to prevent further development of smallholdings and in addition to the primary rights smallholdings in the area should cater for certain tourist facilities that are not harmful to the environment or the character of the area.

To summarise the requirements, needs and vision identified by the spatial development for the application area of each, the need for tourist opportunities is highlighted in all documents and a strong emphasis on sustainable suitable development within the areas such as the application area, and it is of utmost importance that the environment is protected and preserved as much as possible. To balance the attention between the urban and rural areas, to protect the rural areas from unwanted development. There is therefore a need for the proposal and implementation must be in accordance with the guidelines to protect the environment

There is a huge need for employment opportunities in the George Municipality and Tourism opportunities in South Africa as a whole. According to the Tourism, 2020 report released by Statistics South Africa, foreign arrivals dropped by 71% from just over 15,8million in 2019 to less than 5 million in 2020. It is evident that the COVID-19 pandemic impacted the tourism industry quite hard around the world and in South Africa, mainly due to the lockdown.

The proposed accommodation units and associated uses will contribute to the growth of the tourism industry and result in various new, permanent, skilled, and unskilled employment opportunities as well as temporary employment opportunities outlined below.

Permanent employment of staff to manage the day-to-day work at the cottages will be created. Temporary construction jobs will be created during the construction phase at all levels of skills.

A focusing feature of the project will be the provision of training opportunities for students and individuals researching within the application areas environments being natural forests. Additional tourists and visitors in the area will also support the existing tourism facilities and activities such as farm stalls, wine farms, eco-tourism initiates, etc. Downstream economic opportunities as a result of this proposed new development include:

- Built Environment professionals;
- Continuous alien clearing on the protected areas;
- Maintenance of infrastructure;
- Management Services; and
- Tour guide services, etc.

AUGUST 2022 PAGE 31 OF 40



The long-term investment of tourists to the area. From car hire, fuel stations, restaurants, food stores, souvenirs and adventure excursions. There is a need to create these additional, new jobs in George / Wilderness for the tourism industry.

11.2. Desirability

The desirability of a proposed development also relies heavily on consistency with policy documentation but has a distinctly spatial focus. The guideline on Need and Desirability specifically poses the question "Would the approval of this application compromise the integrity of the existing approved and credible municipal IDP and SDF as agreed to by the relevant authorities?"

NEMA also links the desirability of development to the concept of the "best practicable environmental option", this refers to the option that provides the most benefit and causes the least damage to the environment, at a cost acceptable to society, in the long term as well as in the short term. The consideration of alternatives is therefore closely related to this concept.

The proposal is in line with the applicable policy documentation (Western Cape Provincial SDF, Western Cape Rural Development Guidelines, Eden SDF, George SDF, Wilderness Lakes Hoekwil SDF and the George IDP) meaning that it is in line with the spatial proposal and vision for the area whilst complying to the development guidelines for the current proposal. Therefore, the approval of this application would not compromise the integrity of the applicable policy documents agreed to by the relevant authorities.

A focusing feature of the project will be the provision of training opportunities for students and individuals researching within the application areas environments being natural forests. Additional tourists and visitors in the area will also support the existing tourism facilities and activities such as farm stalls, wine farms, eco-tourism initiates, etc.

Another defining factor when considering the desirability specifically for the proposal is in the public interest. The criteria as set out in the Relevant Considerations: Provincial Support Document covers the aspects to consider when determining whether a proposal is in the public interest or not.

CRITERIA	COMPLIANCE
The degree to which	The development of tourism-related uses within the rural
development principles & norms	landscape such as the proposal has not been promoted
and standards will be promoted	properly. A very strong approach is being taken regarding this
or prejudiced	and up to now on a local level it is being treated on a case-to- case basis, but clearly, it has been outlined that more similar developments are encouraged with sustainable and appropriate densification.
	The proposal meets the criteria set out on the provincial and national level for densification and adheres to these principles, hence promoting these principles norms and standards.

AUGUST 2022 PAGE 32 OF 40



CRITERIA	COMPLIANCE
Degree of risk / potential risk	■ The applicant does not foresee any potential risk by allowing the proposal from a planning perspective. This unique portion of land with its unique locational factors can be fully utilised by allowing for the proposal.
	■ The potential risk to the general public could be the impact on the surrounding area and impact on their current land use rights, privacy and degree of disturbance. However, the surrounding properties and the current land uses as indicated on Plan 4: Land Use Pla indicates that the proposal will, in fact, compliment the surrounding area.
Impact on existing and surrounding land uses	The surrounding properties include similar land uses and various other tourist attractions. The proposal will not impact the surrounding land uses, in fact, it will complement the area and surrounding land uses.
Long term benefits (rather than short terms gains)	The vision as mentioned from national to provincial spatial policies is eventually to promote additional tourism developments, in a manner that is sustainable and that would not impact the charter of the area. Providing sought after facilities and amenities. That will be beneficial for the economy of George municipal area and the Eden District as a whole. The proposal will complement the surrounding land uses.

It can, therefore, be concluded that the proposal is regarded as desirable.

11.3. Planning Evaluation

The above boxes for need and desirability can be ticked. The proposal will have an insignificant impact as it is in line with all planning legislation and consistent with the applicable spatial planning policies.

It is clear that the proposal is in line with the applicable spatial planning policies, will not prevent any surrounding landowner to lawfully exercise his/her existing land use rights or detract from the character of the area and can, therefore, be considered to be desirable and suitable for the area that it is to be situated in.

AUGUST 2022 PAGE 33 OF 40



12. SPATIAL PLANNING AND LAND USE MANAGEMENT ACT, 2013 (ACT 16 OF 2013)

Section 42 of SPLUMA prescribe certain aspects that have to be taken into consideration when deciding on a land development application. These are:

- (1). Development principles set out in Chapter 2 of SPLUMA
- (2). Protect and promote the sustainable use of agricultural land
- (3). National and provincial government policies the municipal spatial development framework; and take into account:
 - (i) the public interest;
 - (ii) the constitutional transformation imperatives and the related duties of the State;
 - (iii) the facts and circumstances relevant to the application;
 - (iv) the respective rights and obligations of all those affected;
 - (v) the state and impact of engineering services, social infrastructure and open space requirements; and
 - (vi) any factors that may be prescribed, including timeframes for making decisions.

13. WESTERN CAPE LAND USE PLANNING ACT, 2014 (ACT 3 OF 2014)

The purpose of this Provincial legislation is to consolidate legislation in the Province pertaining to provincial planning, regional planning and development, urban and rural development, regulation, support and monitoring of municipal planning and regulation of public places and municipal roads arising from subdivisions; to make provision for provincial spatial development frameworks; to provide for minimum standards for, and the efficient coordination of, spatial development frameworks; to provide for minimum norms and standards for effective municipal development management; to regulate provincial development management; to regulate the effect of land development on agriculture; to provide for land use planning principles; to repeal certain old-order laws, and to provide for matters incidental thereto.

Section 59 of this Act prescribe the Land Use Planning Principles that apply to all land development in the province. These are summarised in the tables below. The tables below aim to summarise how the proposed development on Wilderness Erf 2003 complies with these planning principles.

AUGUST 2022 PAGE 34 OF 40



13.1. Spatial Justice

CRITERIA	COMPLIANCE	PLANNING IMPLICATION
Past spatial and other development imbalances must be redressed through improved access to and use of land.	N/A	This policy does not apply to the application area.
Spatial development frameworks and policies at all spheres of government must address the inclusion of persons and areas that were previously excluded, with an emphasis on informal settlements, former homeland areas and areas characterised by widespread poverty and deprivation.	N/A	This policy does not apply to the application area. Not a Spatial Development Framework or Policy.
Spatial planning mechanisms, including land-use schemes, must incorporate provisions that enable redress in access to land by disadvantaged communities and persons.	N/A	This policy does not apply to the application area.
Land use management systems should include all areas of a municipality and specifically include provisions that are flexible and appropriate for the management of disadvantaged areas and informal settlements.	N/A	This policy does not apply to the application area.
Land development procedures must include provisions that accommodate access to, and facilitation of, the security of tenure and the incremental upgrading of informal areas.	N/A	The municipality should process this application within the prescribed guidelines of the Land Use Planning By-Law for George Municipality, 2015.
A competent authority contemplated in this Act or other relevant authority considering an application before it, may not be impeded or restricted in the exercise of its discretion solely on the ground that the value of land or property will be affected by the outcome of the application.	Applicable to George Municipality	The municipality should process this application within the prescribed guidelines of the Land Use Planning By-Law for George Municipality, 2015.

AUGUST 2022 PAGE 35 OF 40



CRITERIA	COMPLIANCE PLANNING IMPLICATION			
The right of owners to develop land in accordance with current use rights should be recognised.	COMPLY	The landowners are exercising their current primary land use rights as per the George Integrated Zoning Scheme By-Law, 2017, by constructing their main dwelling house (primary right) and applying to allow for tourist accommodation units (listed consent use).		

13.2. Spatial Sustainability

Promote spatially compact land development, resource-frugal and within the fiscal, institutional and administrative means of the relevant competent authority in terms of this Act or other relevant authority.	COMPLY	 PLANNING IMPLICATION The proposal will allow for a septic tank as no municipal sewer connection is available in the area. There is existing water and electricity available that will be utilised and be adequate. Electricity provision will also be augmented with solar power as well as rainwater harvesting complying with these criteria.
Ensure that special consideration is given to the protection of prime, unique and high potential agricultural land.	N/A	Not Agricultural land.
Uphold consistency of land use measures in accordance with environmental management instruments.	COMPLY	Currently busy with an environmental authorisation process.
Promote and stimulate the effective and equitable functioning of land markets.	COMPLY	 The proposal will impact the functioning of the market in the area, by attracting investment to the area and will be beneficial to the area. The functioning of the land markets in the area will not be impacted in such a way that any of the surrounding properties landowners will be unfairly impacted and negatively impact the 'functioning of land markets.
Consider all current and future costs to all parties for the provision of infrastructure and social services in land developments.	COMPLY	 Any service upgrades at the cost of the applicant. Civil and electrical services report is to be provided with the land use application.

AUGUST 2022 PAGE 36 OF 40



CRITERIA	COMPLIANCE PLANNING IMPLICATION	
Promote land development in locations that are sustainable and limit urban sprawl.	COMPLY	 The proposal is in line with 'suitable development' outside the urban edge as well as the demarcation as per the various spatial planning documents. The application area is earmarked as a "small holding area" in the spatial plans, and no subdivision of further expansion of the mall holding area is proposed.
Result in communities that are viable.	COMPLY	 The proposal will provide opportunities and amenities that were not available in the area before creating a more viable community, allowing members of the community with new economic and employment opportunities. The proposal will enhance the character of the area and supplement the surrounding land uses. The proposal will result in new, permanent employment opportunities.
Strive to ensure that the basic needs of all citizens are met in an affordable way.	N/A This principle does not apply to the application or this development.	
The sustained protection of the environment should be ensured.	COMPLY	Currently busy with an environmental authorisation process.

13.3. Spatial Efficiency

CRITERIA	COMPLIANCE	PLANNING IMPLICATION
Land development should optimise the use of existing resources, infrastructure, agriculture, land, minerals and facilities.	COMPLY	 Any service upgrades at the cost of the applicant. Civil and electrical services report is to be provided with the land use application. Various measures will be implemented to augment services provision. Namely solar power and purifying recycled water and rainwater harvesting.
Integrated cities and towns should be developed.	COMPLY	 The development itself has adequate access, services and functionality. The proposal will contribute to a more integrated town as a whole and have a positive impact on the local economy.
Policy, administrative practice and legislation should promote speedy land	N/A	The municipality should process this application within the prescribed time frames of the Land Use Planning By-Law for George Municipality,

AUGUST 2022 PAGE 37 OF 40



CRITERIA	COMPLIANCE	PLANNING IMPLICATION
development.		2015.

13.4. Spatial Resilience

CRITERIA	COMPLIANCE	PLANNING IMPLICATION
Flexibility in spatial plans, policies and land use management systems are accommodated to ensure sustainable livelihoods in communities most likely to suffer the impacts of economic and environmental shocks.	COMPLY	 The proposal is consistent with the various applicable spatial plans, policies and land use management systems. It will have no negative impact on the livelihood of the community. The Environmental authorisation process is currently ongoing.

13.5. Good Administration

CRITERIA	COMPLIANCE	PLANNING IMPLICATION
All spheres of government should ensure an integrated approach to land-use planning. All government departments must provide their sector inputs and comply with any other statutory requirements during the preparation or amendment of spatial development frameworks. The requirements of any law relating to land development and land use must be met timeously. The preparation and amendment of spatial plans, policy, zoning schemes and procedures for land development and land use applications, should include transparent processes of public participation that afford all parties the opportunity to provide inputs on matters affecting them. The legislation, procedures and	Applicable to George Municipality	This principle has no direct bearing on the application; however, George Municipality is obligated to consider the application fairly and within the timeframes provided in terms of the municipal planning bylaw. What is however important is that all decision making is aligned with sound policies based on nation, provincial and local development policies.

AUGUST 2022 PAGE 38 OF 40



CRITERIA	COMPLIANCE	PLANNING IMPLICATION
administrative practice relating to land development should be clear, promote predictability, trust and acceptance in order to inform and empower members of the public.	COMPLIANCE	PEANNING IMPLICATION
A spatial development framework, zoning scheme or policy should be developed in phases and each phase in the development thereof should include consultation with the public and relevant organs of state and should be endorsed by the relevant competent authority.		
Decision-making procedures should be designed to minimise negative financial, social, economic or environmental impacts.		
Development application procedures should be efficient and streamlined and timeframes should be adhered to by all parties.		
Decision-making in all spheres of government should be guided by and give effect to statutory land use planning systems.		

14. CONCLUSION

The purpose of this specialist report was to identify the administrative process, legal requirements and policies that are directly applicable to the proposed development and to ensure compliance with the principles contained therein as for as reasonably possible.

In summary, the proposed development as envisaged:

- 1. Wilderness Erf 2003 requires land-use approval for consent use to allow for the proposed (4x) additional dwelling units.
- 2. The total development area (dwelling house + 4x tourist accommodation units) will be 1250m² in total, compared to 1464m² disturbance area of Alternative 1. It is clear that the preferred alternative has a smaller disturbance area. The local municipality is not entirely in favour of the septic tank system as the steepness of the driveway might be an obstacle for the honeysucker and therefore would prefer

AUGUST 2022 PAGE 39 OF 40



- the package plant sewer reticulation system used by the preferred alternative. Therefore, the preferred alternative is more desirable. this option is preferred.
- 3. An application must also be made for the amendment / deletion of condition 2.9 (a)(iii) of the rezoning and subdivision approval dated 25 August 1994 to allow for more than 1x dwelling unit on Wilderness Erf 2003.
- 4. The Title deeds for Wilderness Erf 2003 do not contain any restrictive conditions that prevent the proposal.
- 5. The following specialist inputs will be required for the proposed development proposal:
 - Civil Services Report Civil Engineer;
 - Geotechnical investigation Geotechnical Engineer;
 - Electrical Services Report Electrical Engineer;
 - Architectural Proposal Architect;
 - Visual Impact Assessment Architect; and
 - Prepare Environmental Impact Assessment for Environmental Authorisation-Environmental Consultant.
- 6. Adequate access to the application area is obtained from the existing servitude road that runs along the northern boundary of the property.
- 7. From the parking areas and the main dwelling house, there will be wooden decking walkways 1.5m above the forest floor meandering through the trees to the cottages having minimal disturbance.
- 8. The 4x cottages are to be constructed on stilts about 4-5m above ground levels to be very light on the environment.
- 9. The proposal will have no impact on the character of the area.
- 10. Is consistent with the various applicable spatial planning policies and land use management legislation.
- 11. There is a great need for a proposal; it is highly desirable and suitable for the area.

It is the considered opinion that the proposed development will achieve a sensitive balance between the natural environment, the built environment, and the social-economic environment, that is imperative to ensure sustainable development.

> Marike Vreken Urban and Environmental Planners August 2022

AUGUST 2022 PAGE 40 OF 40