### SCREENING REPORT FOR AN ENVIRONMENTAL AUTHORIZATION OR FOR A PART TWO AMENDMENT OF AN ENVIRONMENTAL AUTHORISATION AS REQUIRED BY THE 2014 EIA REGULATIONS – PROPOSED DEVELOPMENT FOOTPRINT ENVIRONMENTAL SENSITIVITY

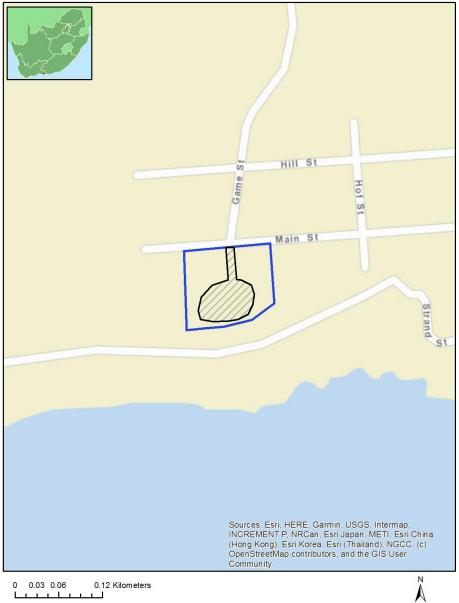
EIA Reference number: None Project name: Erf 155 Keurboomstrand Project title: Residential Development Date screening report generated: 30/07/2020 17:57:30 Applicant: Ferpa (PtyP Ltd Compiler: JKingwill Compiler signature:

### Table of Contents

Proposed Project Location	. 3
Orientation map 1: General location	. 3
Map of proposed site and relevant area(s)	.4
Cadastral details of the proposed site	.4
Wind and Solar developments with an approved Environmental Authorisation or applications under consideration within 30 km of the proposed area	. 5
Environmental Management Frameworks relevant to the application	. 5
Environmental screening results and assessment outcomes	. 5
Relevant development incentives, restrictions, exclusions or prohibitions	. 5
Map indicating proposed development footprint within applicable development incentive, restriction, exclusion or prohibition zones	.6
Proposed Development Area Environmental Sensitivity	. 6
Specialist assessments identified	. 7
Results of the environmental sensitivity of the proposed area.	.9
MAP OF RELATIVE AGRICULTURE THEME SENSITIVITY	.9
MAP OF RELATIVE ANIMAL SPECIES THEME SENSITIVITY1	LO
MAP OF RELATIVE AQUATIC BIODIVERSITY THEME SENSITIVITY1	11
MAP OF RELATIVE ARCHAEOLOGICAL AND CULTURAL HERITAGE THEME SENSITIVITY	L2
MAP OF RELATIVE CIVIL AVIATION THEME SENSITIVITY1	L3
MAP OF RELATIVE PLANT SPECIES THEME SENSITIVITY1	14
MAP OF RELATIVE DEFENCE THEME SENSITIVITY1	۱5
MAP OF RELATIVE TERRESTRIAL BIODIVERSITY THEME SENSITIVITY	16

### Proposed Project Location

### Orientation map 1: General location



**General Orientation: Erf 155 Keurboomstrand** 

## HIL ST

### Map of proposed site and relevant area(s)

### Cadastral details of the proposed site

### Property details:

No	Farm Name	Farm/ Erf No	Portion	Latitude	Longitude	Property Type
1	KEURBOOMSTRAND	155	0	34°0'15.48S	23°27'7.22E	Erven
2	KEURBOOMSTRAND	391	0	34°0'12.58S	23°27'16.1E	Public Place

Development footprint<sup>1</sup> vertices:

Footprint	Latitude	Longitude
1	34°0'11.98S	23°27'16.06E
1	34°0'11.95S	23°27'16.42E
1	34°0'13.14S	23°27'16.54E
1	34°0'13.16S	23°27'16.72E
1	34°0'13.33S	23°27'17.18E
1	34°0'13.68S	23°27'17.33E
1	34°0'14.05S	23°27'17.24E
1	34°0'14.43S	23°27'17.05E
1	34°0'14.6S	23°27'16.6E
1	34°0'14.68S	23°27'16.1E
1	34°0'14.69S	23°27'15.51E
1	34°0'14.61S	23°27'14.92E
1	34°0'14.28S	23°27'14.82E
1	34°0'13.79S	23°27'14.96E
1	34°0'13.35S	23°27'15.45E
1	34°0'13.16S	23°27'16.15E

<sup>1</sup> "development footprint", means the area within the site on which the development will take place and incudes all ancillary developments for example roads, power lines, boundary walls, paving etc. which require vegetation clearance or which will be disturbed and for which the application has been submitted.

Disclaimer applies 30/07/2020

### 1 34°0'11.98S 23°27'16.06E

Wind and Solar developments with an approved Environmental Authorisation or applications under consideration within 30 km of the proposed area

No nearby wind or solar developments found.

### Environmental Management Frameworks relevant to the application

No intersections with EMF areas found.

### Environmental screening results and assessment outcomes

The following sections contain a summary of any development incentives, restrictions, exclusions or prohibitions that apply to the proposed development footprint as well as the most environmental sensitive features on the footprint based on the footprint sensitivity screening results for the application classification that was selected. The application classification selected for this report is:

Transformation of land | From open space or Conservation | Transformation of land - From open space or Conservation.

Relevant development incentives, restrictions, exclusions or prohibitions The following development incentives, restrictions, exclusions or prohibitions and their implications that apply to this footprint are indicated below.

Incenti ve, restricti on or prohibi tion	Implication
South African Conserva tion Areas	https://screening.environment.gov.za/ScreeningDownloads/DevelopmentZones/SACA D_OR_2020_Q1_Metadata.pdf

## Map indicating proposed development footprint within applicable development incentive, restriction, exclusion or prohibition zones



Project Location: Erf 155 Keurboomstrand

### Proposed Development Area Environmental Sensitivity

The following summary of the development footprint environmental sensitivities is identified. Only the highest environmental sensitivity is indicated. The footprint environmental sensitivities for the proposed development footprint as identified, are indicative only and must be verified on site by a suitably qualified person before the specialist assessments identified below can be confirmed.

Theme	Very High sensitivity	High sensitivity	Medium sensitivity	Low sensitivity
Agriculture Theme			Х	
Animal Species Theme		Х		
Page 6 of 16				Disclaimer annlies

Aquatic Biodiversity Theme			Х
Archaeological and Cultural Heritage Theme		х	
Civil Aviation Theme		Х	
Plant Species Theme		Х	
Defence Theme			Х
Terrestrial Biodiversity Theme	Х		

### Specialist assessments identified

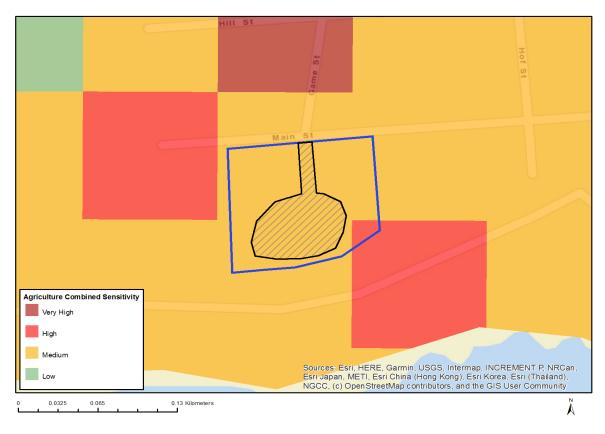
Based on the selected classification, and the environmental sensitivities of the proposed development footprint, the following list of specialist assessments have been identified for inclusion in the assessment report. It is the responsibility of the EAP to confirm this list and to motivate in the assessment report, the reason for not including any of the identified specialist study including the provision of photographic evidence of the footprint situation.

Ν	Specia	Assessment Protocol
	list	A35635116111 FT010001
0		
	assess ment	
1	Landsca pe/Visu al Impact Assessm ent	https://screening.environment.gov.za/ScreeningDownloads/AssessmentProtocols /DraftGazetted General Requirement Assessment Protocols.pdf
2	Archaeo logical and Cultural Heritage Impact Assessm ent	https://screening.environment.gov.za/ScreeningDownloads/AssessmentProtocols /DraftGazetted General Requirement Assessment Protocols.pdf
3	Palaeon tology Impact Assessm ent	https://screening.environment.gov.za/ScreeningDownloads/AssessmentProtocols /DraftGazetted_General_Requirement_Assessment_Protocols.pdf
4	Terrestri al Biodiver sity Impact Assessm ent	https://screening.environment.gov.za/ScreeningDownloads/AssessmentProtocols /DraftGazetted Terrestrial Biodiversity Assessment Protocols.pdf
5	Aquatic Biodiver sity Impact Assessm ent	https://screening.environment.gov.za/ScreeningDownloads/AssessmentProtocols /DraftGazetted_Aquatic_Biodiversity_Assessment.pdf
6	Hydrolo gy Assessm ent	https://screening.environment.gov.za/ScreeningDownloads/AssessmentProtocols /DraftGazetted_General_Requirement_Assessment_Protocols.pdf
7	Socio- Economi c	https://screening.environment.gov.za/ScreeningDownloads/AssessmentProtocols /DraftGazetted_General_Requirement_Assessment_Protocols.pdf

	Assessm ent	
8	Plant Species Assessm ent	https://screening.environment.gov.za/ScreeningDownloads/AssessmentProtocols /DraftGazetted_General_Requirement_Assessment_Protocols.pdf
9	Animal Species Assessm ent	https://screening.environment.gov.za/ScreeningDownloads/AssessmentProtocols /DraftGazetted General Requirement Assessment Protocols.pdf

### Results of the environmental sensitivity of the proposed area.

The following section represents the results of the screening for environmental sensitivity of the proposed footprint for relevant environmental themes associated with the project classification. It is the duty of the EAP to ensure that the environmental themes provided by the screening tool are comprehensive and complete for the project. Refer to the disclaimer.



### MAP OF RELATIVE AGRICULTURE THEME SENSITIVITY

Very High sensitivity	High sensitivity	Medium sensitivity	Low sensitivity
		Х	

Sensitivity	Feature(s)
Medium	Land capability;06. Low-Moderate/07. Low-Moderate/08. Moderate

# Hill 51 Main 51 Job Strates - Esti, HERE, Garmin, USGS, Internap, INCREMENT P. NRGan. Bir Gas Medium Low

### MAP OF RELATIVE ANIMAL SPECIES THEME SENSITIVITY

Very High sensitivity	High sensitivity	Medium sensitivity	Low sensitivity
	Х		

Sensitivity	Feature(s)
High	Aves-Circus maurus
Medium	Amphibia-Afrixalus knysnae
Medium	Insecta-Aloeides pallida juno
Medium	Reptilia-Tetradactylus fitzsimonsi
Medium	Sensitive species 1
Medium	Insecta-Aloeides thyra orientis
Medium	Sensitive species 6

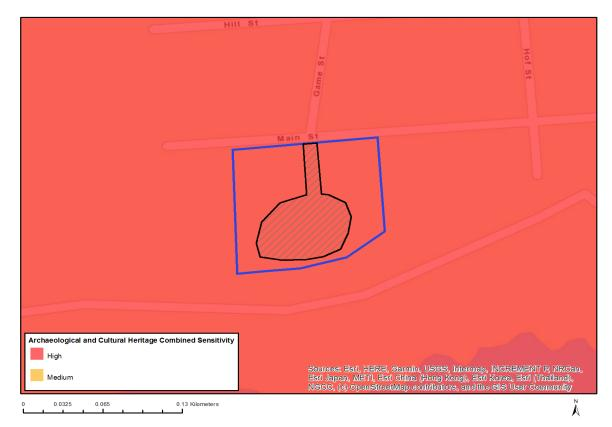


### MAP OF RELATIVE AQUATIC BIODIVERSITY THEME SENSITIVITY

Very High sensitivity	High sensitivity	Medium sensitivity	Low sensitivity
			Х

Sensitivity	Feature(s)	
Low	Low sensitivity	

## MAP OF RELATIVE ARCHAEOLOGICAL AND CULTURAL HERITAGE THEME SENSITIVITY



Very High sensitivity	High sensitivity	Medium sensitivity	Low sensitivity
	Х		

Sensitivity	Feature(s)
High	Within coastal belt
High	Within 500 m of a heritage site
High	Within 1 km of a protected area

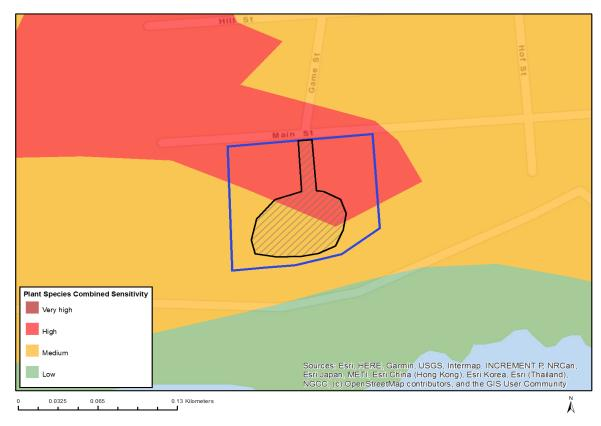
# HIL S1 Main S1 Image: S1

### MAP OF RELATIVE CIVIL AVIATION THEME SENSITIVITY

Very High sensitivity	High sensitivity	Medium sensitivity	Low sensitivity
	Х		

Sensitivity	Feature(s)
High	Within 8 km of other civil aviation aerodrome

### MAP OF RELATIVE PLANT SPECIES THEME SENSITIVITY



Very High sensitivity	High sensitivity	Medium sensitivity	Low sensitivity
	Х		

Sensitivity	Feature(s)
High	Ruschia duthiae
Medium	Ruschia duthiae
Medium	Sensitive species 273
Medium	Erica glandulosa subsp. fourcadei
Medium	Erica glumiflora
Medium	Sensitive species 287
Medium	Pterygodium cleistogamum
Medium	Acmadenia alternifolia
Medium	Muraltia knysnaensis
Medium	Leucospermum glabrum
Medium	Lampranthus pauciflorus



### MAP OF RELATIVE DEFENCE THEME SENSITIVITY

Very High sensitivity	High sensitivity	Medium sensitivity	Low sensitivity
			Х

Sensitivity	Feature(s)	
Low	Low sensitivity	



### MAP OF RELATIVE TERRESTRIAL BIODIVERSITY THEME SENSITIVITY

Very High sensitivity	High sensitivity	Medium sensitivity	Low sensitivity
Х			

Sensitivity	Feature(s)
Very High	Vulnerable ecosystem
Very High	Critical Biodiversity Area 1